VERTEBRATE ASSESSMENT OF THE PROPOSED EXPANDED ESKOM SERVICE FACILITIES TO STEELPOORT MINES, LIMPOPO PROVINCE

by

I.L. Rautenbach Ph.D., Pr.Nat.Sci. A.C. Kemp Ph.D., Pr.Nat.Sci. J.C.P. van Wyk M.Sc., Pr.Nat.Sci.



Table of Contents

Declaration of Professional Standing and Independence:	
ABSTRACT	
1. INTRODUCTION	
2. ASSIGNMENT – Protocol	
2.1 Initial preparations:	
2.2 Fauna assessment	
2.3 General	
3. RATIONALE	
4. SCOPE AND OBJECTIVES OF THE STUDY	
5. STUDY AREA	
6. METHODS	
6.1 Field Survey	
6.2 Desktop Survey	
6.3 Specific Requirements	
7. RESULTS	
7.1 Mammals	
7.1.1 Mammal Habitat Assessment	
7.1.2 Observed and Expected Mammal Species Richness	
7.1.3 Red Listed Mammals	
7.1.4 Mammal Species Richness	
7.2 Birds	
7.2.1 Bird Habitat Assessment	
7.2.2 Observed and Expected Bird Species Richness	
7.2.3 Red Listed Birds	
7.2.4 Bird Species Richness	
7.3 Herpetofauna	
7.3.1 Herpetofauna Habitat Assessment	
7.3.2 Observed and Expected Herpetofauna Species Richness	
7.3.3 Red Listed Herpetofauna	
7.3.4 Herpetofauna Species Richness	
8. FINDINGS AND POTENTIAL IMPLICATIONS	
8.1 Impact Assessment	
8.2 Potential Impacts	36
8.3 Impact Assessment Criteria	37
9. LIMITATIONS, ASSUMPTIONS AND GAPS IN INFORMATION	
10. RECOMMENDED MITIGATION MEASURES	
11. CONCLUSION	
12. LITERATURE SOURCES	
13 CURRICULUM VITAE	44

Declaration of Professional Standing and Independence:

We,

Ignatius Lourens Rautenbach (SACNASP # 400300/05) Alan Charles Kemp (SACNASP # 400059/09) and Jacobus Casparus Petrus van Wyk (SACNASP # 400062/09), declare that we:

- hold higher degrees in the biological sciences, which allowed registration by S.A. Council for National Scientific Professions (SACNASP) as Professional Zoologists that sanction us to function independently as specialist scientific consultants;
- declare that as per prerequisites of the Natural Scientific Professions Act No. 27 of 2003 this project was our own work from inception and reflects exclusively our observations and unbiased scientific interpretations, and executed to the best of our abilities;
- abide by the Code of Ethics of the SACNASP;
- are committed to biodiversity conservation but concomitantly recognize the need for economic development. Whereas we appreciate opportunities to learn through constructive criticism and debate, we reserve the right to form and hold our own opinions within the constraints of our training, experience and results and therefore will not submit willingly to the interests of other parties or change our statements to appease them;
- are subcontracted as specialist consultants by Nsovo Consulting CC for the project "Vertebrate Assessment of the Proposed Expanded Eskom Service Facilities to Steelpoort Mines, Limpopo Province", as described in this report;
- have no financial interest in the proposed development other than remuneration for the work performed;
- do not have, and will not have in the future, any vested or conflicting interests in the proposed development;
- undertake to disclose to Nsovo Consulting CC and its client(s) as well as to the competent authority any material information that may have the potential to influence any decisions by the competent authority, as required in terms of the Environmental Impact Assessment Regulations 2006;
- reserve the right to only transfer our intellectual property contained in this report to the client(s), (party or company that commissioned the work) on full payment of the contract fee. Upon transfer of the intellectual property, we recognise that written consent from the client will be required for any of us to release of any part of this report to third parties.

A. Im

I.L. Rautenbach

J.C.P. van Wyk

A.C. Kemp

ABSTRACT

No ecologically sensitive areas or systems that warrant special conservation attention were identified on substation sites 1, 2 or 3, or notionally along the proposed routes of the power lines connecting them. Consequently, with the present level of understanding there is no reason to redirect the proposed routes. It is furthermore not foreseen that any Red Data species in the area will ultimately be displaced or even unduly affected by the intended development.

Of the three sites proposed for the construction of the new substation, Alternative Site 1 is recommended, since it is ecologically already the most transformed. However, no ecological objection will be raised should Sites 2 or 3 be selected. It is anticipated that the floral composition of the power line servitudes will be altered towards one dominated by grass as result of regular bush clearing. It is further foreseen that, for practical reasons, fires will be avoided, resulting in rank grass cover that will support higher population densities of more common pioneering terrestrial species.

It would appear that the proposed routes for the new power lines were as far as possible carefully plotted to avoid sensitive areas (Fig. 13). Within the level of insight in the current phase in the decision-making process, no new sites or routes are offered that will improve on the ESKOM proposals herein evaluated. However, it is suggested that, once ESKOM has made a final decision on a preferred substation site and associated route(s) for power lines, these are subjected to a 'walk-though' scrutiny by floral and vertebrate specialists to finalize the decision-making process.

According to ESKOM's Impact Assessment Criteria, the Significance Ranking is 44, which equates to a ranking of "High". We are of the opinion that this Ranking / Significance over-estimate the projected project's consequences to vertebrate species diversity and population densities.

1. INTRODUCTION

We were engaged by Dimela-Eco CC on behalf of Nsovo Consulting to assess the mammal, bird, reptile, and amphibian species richness of proposed alternative terrains for the new Senakangwedi B substation and associated power lines. These will be part of expansions and additions to ESKOM's energy provision for the present and future chromium, vanadium and aluminium mines in the Steelpoort area. The quality of vertebrate habitats were assessed and used as a mechanism to deduce the likelihood of species occurrences.

During the 22/23 January 2014 site visits arranged for specialists to scrutinize proposed sites, respective personnel from ESKOM's Transmission and Distribution Divisions disagreed on the suitability of the proposed sites for the Senakangwedi B

substation. Although the specialists visited and inspected these sites, it was decided that ESKOM will arrange inter-corporate meetings between the respective divisions to define proposed development sites acceptable to both disciplines.

Another site visit was conducted on 27 March 2014, under the guidance of an ESKOM project manager and other officials. Initially five new prospective sites were introduced, but during this visit it was decided to withdraw two sites as development candidates, thus narrowing specialist scrutiny to three potential development sites. The primary consideration in selecting these was their proximity to future clients. ESKOM officials were clear that specialists are free to propose additional development sites, and especially air their opinions regarding prospective route(s) of incoming power lines.

2. ASSIGNMENT – Protocol

This assignment is in accordance with the 2010 EIA Regulations (No. R. 543-546, Department of Environmental Affairs and Tourism, 18 June 2010) emanating from Chapter 5 of the National Environmental Management Act, 1998 (Act No. 107 of 1998).

The assignment is interpreted as follows: Compile a scholarly report of the vertebrate fauna of the site, with emphasis on Red Data species that occur or may occur on the alternative sites. In order to compile this, the following had to be done:

2.1 Initial preparations:

• Obtain all relevant maps and information on the natural environment of the concerned area. This includes information on Red Data vertebrate species that may occur in the to-be-affected area.

2.2 Fauna assessment

- Compile lists of the vertebrates that can be expected in the area targeted for development.
- Assess the quantitative and qualitative condition of suitable habitats for the Red Listed vertebrates that may occur in the area.
- Identify the Red Data species that occur (or may occur).
- Express an opinion pertaining to the conservation status of Red Data species habitats.

2.3 General

- Identify and describe particular ecologically sensitive areas.
- Identify problem areas in need of special treatment or management, e.g. bush encroachment, erosion, water pollution, degraded areas, reclamation areas.
- Make recommendations on aspects that should be monitored during development.

3. RATIONALE

Environmental conservation is no longer the prerogative of vocal left-wing 1960sstyle green activist NGOs. Instead it is now universally appreciated that a rapidlygrowing and more demanding human population is continuing to place exponential stress on the earth's resources with irredeemable costs to ecosystems. It is also recognized that ecosystems are in fact nature's 'engine room' to manufacture fundamental live-support products for plants, animals and humans. Environmental degradation ranges from mega-problems such as global warming, demand for power, land-use practices to indiscriminate use of household chemicals.

The new conservation awareness is settling at all levels ranging from consumers, school curricula, communities to governments. This new consciousness is typified by vigorous debate and empathy, and sometimes by decisiveness (viz. new legislation).

In South Africa, a number of acts (viz. the Environmental Conservation Act [Act 73 of 1989], the National Water Act. [Act No 36 of 1998], The National Heritage Resources Act [No. 25 of 1999], Environmental Conservation Act [Act 73 of 1989], The Constitution of the Republic of South Africa Act [No 108 of 1996], the National Environmental Management Act [NEMA] [Act 107 of 1998 as amended in 2010], the National Heritage Resources Act No. 25 of 1999, the National Environmental Management Biodiversity Act, [Act 10 of 2004], the National Environmental Management: Waste Act [NEM:WA] [Act 59 of 2008], and the Environmental Impact Assessment Regulations: GN R. 543-546 of 18 June 2010, as amended (Gazette No 33306 - Regulation 547)) call developers (and by implication consumers), the scientific community and conservation agencies to task to minimise environmental The conduct of natural scientists is directed by The Natural Scientific impact. Professions Act (Act 27 of 2003). Nowadays a development prerogative is to precede new constructions by a multidisciplinary environmental investigation to assess the conservation costs. This is to ensure that best conservation practices are applied during the planning, construction and operational phases of new developments.

4. SCOPE AND OBJECTIVES OF THE STUDY

- To define vertebrate habitat types present within the collective area of the three proposed developments and the notional connecting power line routes;
- To qualitatively and quantitatively assess the significance of vertebrate habitat components and current general conservation status of the three areas highlighted for the substations and the servitudes for the connecting power lines;
- To identify and comment on ecologically sensitive areas;
- To comment on connectivity with adjacent natural vegetation and habitats;
- To provide a list of mammals, birds, reptiles and frogs that occur or might occur, and to identify species of conservation importance;
- To highlight potential impacts of the proposed development on the vertebrate species richness of the study site, and

- To provide management recommendations to mitigate negative and enhance positive impacts should the proposed development be approved.
- To consider and motivate alternative substation locations and power line routes within a zone of < 1 km either side from the proposed routes.

5. STUDY AREA

Mines are substantial consumers of electricity. Presently energy is routed via hightension 400kV lines to the Senakangwedi Substation just outside Steelpoort on the R555 (24° 48' 46"S; 30° 04' 40"E) (Fig. 4). Here electricity is transformed as per client requirements and distributed to such mines as Tweefontein, Lannex and Tobatse, and the Lion Ferrochrome processing plant. A need for increased power provision has been identified. In order to facilitate the plans to increase service capacity, ESKOM has finalised plans for a new power line from the Senakangwedi Substation westwards along the R555 (Fig. 2), which has already received the prerequisite approval. The new Senakangwedi B substation will be connected to this line for power supply, as well as to a secondary source in case of power interruptions to the first. From the new Senakangwedi B substation, provision lines will be constructed to connect consumers.

Steelpoort is located in the extensive Steelpoort valley (Fig. 4), flanked by the Leole and Steelpoort Mountain ranges, and is halfway between Stofberg and Burgersfort along the R555 road in the Limpopo Province. The valley's summer rainfall environment supports vegetation adapted to its semi-arid conditions (See Section 5 and particularly the sister report dealing with vegetation). All the new ESKOM developments will be on the rather flat savannah plains in the Steelpoort district along the valley of the Steelpoort Basin, with the Steelpoort River to the north-west of the intended developments. Mountainous terrain is avoided (Figs. 1, 3 & 12). The general area targeted for development has for decades been subjected to intense and persistent cattle grazing, which has resulted in widespread encroachment of mostly Acacia scrub. As result of the shade effect of the dense scrub, as well as fires and heavy grazing, basal cover is poor in both density and quality. These conditions reflect directly on the conservation status of the terrestrial habitat type. Trees with high and broad canopies are few and far between (if at all), in this instance, having a direct bearing on availability of arboreal (tree-living) mammals and general availability and productivity of insects, fruits and seeds. There are no rupiculous (rock-dwelling) or wetland habitats present on any of the three proposed substation development sites.

At his stage of the planning process, three alternative sites for a new Senakangwedi B substation are under consideration. All three have been selected for their proximity to new consumers. The surface area of such a substation where biota will be replaced is relatively small (*ca.* 600 X 600 meters), which is insignificant relative to that of the district (or that comprised by the six farms to be affected), and modest compared to the sum total of the natural environment to be transformed along the servitudes underneath the new power lines. It thus follows that the environmental impact of the power lines requires more focused consideration.

The new developments will be located on the farms Dwars Rivier 372 KT, Frischgewaagd 359 KT, Kalkfontein 367 KT, Spitskop 333 KT, Steelpoort Park 366

KT and Tweefontein 360 KT. To gain a better understanding of the impact of the developments on the ecological dynamics of the area, these six farms are collectively considered when ascertaining vertebrate species richness and environmental changes.

The region in the vicinity of where the new power installations are envisaged consists of a mosaic of grazing land amongst mixed scrub, compromised woodlands and, to the north-west of the R555, extensive formal and informal urban developments (Fig. 2). Several industrial sites (particular associated with mining) are present in the general area of the envisaged developments. Chromium, vanadium and aluminium mining has progressively taken over some agrarian land for a more economically rewarding but destructive form of land-use.

Nominally, the major portion of the site falls in Mucina and Rutherford's (2006) Sekhukhune Mountain Bushveld vegetation unit, with only the Senakangwedi Substation and a short portion of its connecting power line falling in the Sekhukhune Plains Bushveld. However, the floral composition of these vegetation units has been altered by over-utilization.

Substrates vary between red sandy soils to light clay with some gravel, and are of Gabbro or Norite origins. These soil types are conducive to burrowing. Termitaria have been recorded; moribund termitaria are indicative of certain small mammals, birds and reptiles that are partial to these structures for refuge.

The biotic conservation condition of the area to be subjected to the envisioned development is rated as below average, mostly as result of bush encroachment caused by persistent overgrazing. Authorities normally request an overview of the 500 meters of adjoining properties, which in this instance is similar for the three notional substations and connecting power lines.

Potentially, the construction and operation of the new connecting power lines has a greater potential for causing an ecological imbalance along their servitudes. However, the advice of environmental specialists during the 22/23 January 2014 site meeting was heeded, so that the latest planning phase now avoids invading the fenced conservation area immediately west of Alternative 3 site for the substation, and furthermore, power lines are plotted to avoid hillsides and wherever possible to use existing servitudes for new lines (Fig. 3).

No daytime roosting sites for discerning cave bats have been recorded (viz. deep caves, mine adits, hollow baobab trees). However, whispering bats are likely to find roosting opportunities in the district and commute to hawk *inter alia* over the study site. Vesper bats are certain to find daytime roosting opportunities in structures of civilization.

The physiognomic characters of the three ESKOM identified sites for a new substation are as follows:

ALTERNATIVE 1:

Spatially, this site is defined by the following coordinates measured towards its middle: 24° 55' 06"S' 30° 06' 52"E. The servitude for the powerline for Alternative 1 will cover a distance of 25,935km.

This multi-sided site is roughly 600 X 600 meters in extent, and is situated between the electrical security fence of the mine compound along its western boundary, and the R577 to Kennedy's Vale. To the east of the R577 is a solitary koppie that will not be affected by the intended development. The existing small Uchaba substation is located in an enclave just outside the south-eastern portion of the site (Fig. 5). The site is dominated by a dense stand of tall grass and a sparse stand of scrub, especially towards the north-west (Fig. 6). The typical arid plains woodland of the area has obviously forcibly been removed. The substrate consists of compacted clayish soil hard enough to discourage the construction of tunnels by burrowing animals.

Ecologically, the site is judged to be severely compromised and its conservation rating is therefore considered to be "Very Low".

ALTERNATIVE 2:

Spatially, this site is defined by the following coordinates measured towards its middle: 24° 53' 45"S' 30° 06' 43"E. The powerline servicing this Alternative will be 21,455km in length.

The terrain set aside is less than 600 X 600 meters, and consists of ecologically disturbed and arid plains woodlands that regressed to predominantly isolated *Acacia burkei* trees. In places, dense stands of immature *Aloe castanea* were recorded (Fig. 7). A slight rocky rise fails to offer rupiculous habitat for creatures partial to nooks and crannies amongst rocks. A small portion of the site has been tilled in the past but is now ecologically reclaimed by a dense stand of *Euclea* plants growing on compacted red sandy soil (Fig. 8).

The conservation status of the site is rated as "Low". Although the flora of the site has not been displaced, it has been over-utilized.

ALTERNATIVE 3:

Spatially, this site is defined by the following coordinates measured towards its middle: 24° 52' 51"S' 30° 08' 12"E. The servitude for the powerline for this alternative will be 26,227km.

This site is 750 X 660 meters along it longer sides. It is located immediately east of a protected property that is game-fenced (Fig. 9). The poor basal cover and substandard stand of trees on the proposed site for the new substation (Figs. 10 & 11) is in stark contrast to the well-developed woodland within the protected area (Fig. 12). This proposed development site is heavily grazed by cattle in the traditional manner (Fig. 11); clearly without management considerations.

The conservation status of this site is rated as "Low" and is judged to be in a downward spiral. The terrestrial and arboreal habitats of this site have been overutilized by cattle grazing and fires.

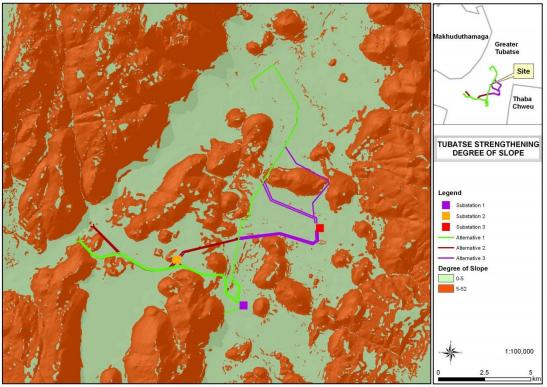


Figure 1: Map of the study area illustrating the fact that ESKOM avoided hillsides by routing the power line along the valley floor with a degree of slope 0 - 5°.

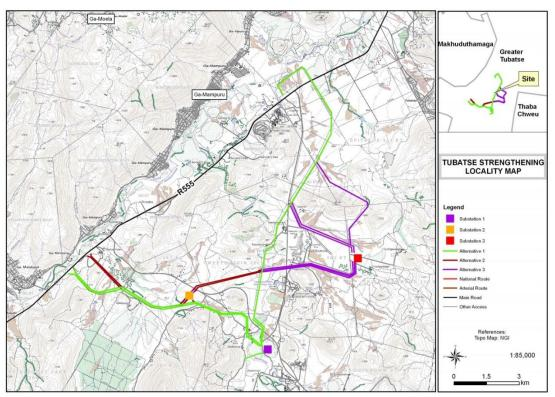


Figure 2: Topocadastral map illustrating the three proposed locations for the new substation, and the associated incoming and outgoing power lines that would connect it to the Senakanwedi Substation and to the end of the new (to be constructed) southwest orientated line parallel to the R555.

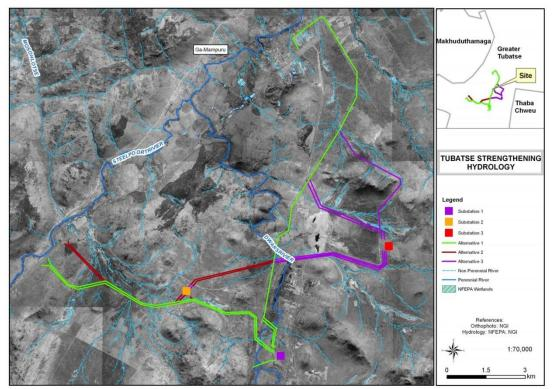


Figure 3: The hydrology of the general area targeted for a new substation on one of three alternative sites, and accompanying high tension power lines. The relief discernable on the map amply illustrate that the power lines are indeed planned to skirt mountains and the conservation area west of the proposed alternative site 3 for the substation.



Figure 4: A westerly view over a part of the existing Senakanwedi Substation where 400kW power is transformed to conform to the desiderata of clients.



Figure 5: The modest Uchuba Substation that is located in the south-eastern corner of the proposed Alternative 1 site for the new substation.



Figure 6: A view southwest over the development area for Alternative 1 site for the new substation. The entire proposed development area has been transformed into tall grassland by deforestation, probably for tilling.



Figure 7: A westerly view over the major portion of the Alternative 2 site for the proposed new substation. Although not transformed by invasive land-use practices, it is concluded that mature trees have been reduced. Dense patches of aloes occur in some areas.



Figure 8: A north-westerly view over the Alternative 2 site. This image portrays a small sector transformed by deforestation of indigenous woodland components and subsequently invaded by low scrub.



Figure 9: A southerly view over the western border of the proposed Alternative 3 site, formed by a game fence and road. The veld within the area protected by the game fence is characterised by good basal cover and taller trees with denser canopies.



Figure 10: A northerly view over the proposed Alternative 3 site. It is clear that the basal cover has been subjected to a recent fire, whereas the stands of trees are not as dense and tall as those within the protected area.



Figure 11: Another northerly view over proposed Alternative 3 development site, reiterating the post-fire condition of the grass cover and the more scattered stands of stunted trees.



Figure 12: A view from the Alternative 3 site over the protected area beyond the game fence, which contrasts its dense and high nature of the more natural woodland, particularly to the south-east, relative to areas impacted by such high-impact land-use practices illustrated in Figs. 8 & 9.

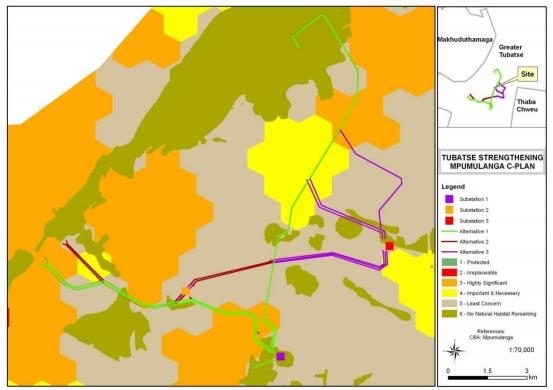


Figure 13: C-Plan of the to-be-affected area overlying the six farms mentioned on page 7, formerly on the Mpumalanga but currently reallocated to the Limpopo Province.

6. METHODS

Site visits were conducted on 22 and 23 January 2014 and again on 27 March 2014. Before and after the field excursions, desk-top studies using Google Earth technology were conducted to gain bird's eye perspectives of the of the topography and the extent of the proposed development on the environment. During the site visits, critical matters pertaining to the assignment were clarified with ESKOM personnel. The three alternative positions for the new substation currently under consideration were eventually investigated. The routes for incoming and outgoing power lines were only released in early April 2014. During the 27 March 2014 site visit the then assumed best-practise routes of the connecting power lines were considered (Figs. 1 & 13).

The species richness of all three higher taxa for the general area south of the R555 on the six farms cited above is derived, and these are then interpreted in view of the planned developments. The study site is hence defined as the three alternative sites proposed for the new substation, as well as the linear terrains to be affected by the power lines serving the selected substation site (Figs. 1, 2 & 3). These overlie the six farms listed on page 7. In order to accommodate migrations, the adjoining areas of the to-be-affected farms were considered when species lists were compiled.

The footprint for the new substation will only be *ca.* 600 X 600 meters but environmental destruction will *in situ* be total. Ecologically, this loss will be insignificant, especially when considered in the context of the extensive rural

character of the surrounding area south of the R555. The impact of incoming and outgoing power lines will be more extensive given their ultimate length. The footprints of pylons will be relatively insignificant. The servitude for the power lines will be linear and although it will not be subject to further development it will be regularly bush-cleared with concomitant collateral ecological damage biased towards a rank grass cover.

Within natural areas the observed and derived presence of vertebrates associated with the recognized habitat types of the study site, were recorded. This was done with due regard to the well recorded global distributions of Southern African vertebrates coupled to the qualitative and quantitative nature of recognized habitats.

One kilometre zones on either side of the proposed power lines were sampled in the field and scrutinized on Google Earth. Should sensitive ecological areas or systems are identified along the proposed routes the lines can be redirected within these zones.

6.1 Field Survey

During the site visit mammals were identified by visual sightings through random transect walks and patrolling with a vehicle. No trapping or mist netting was conducted, as the terms of reference did not require such intensive work. In addition, mammals were also identified by means of spoor, droppings, burrows or roosting sites, and birds from old nests, moulted feathers, food remains, droppings and/or tracks. No field surveys were conducted for avi- or herpetofaunas.

Three criteria were used to gauge the probability of occurrences of vertebrate species on the study site. These include known distribution ranges, habitat preferences and the qualitative and quantitative presences of suitable habitats.

6.2 Desktop Survey

As many mammals and herpetofauna are either secretive, nocturnal, hibernators and/or seasonal, distributional ranges and the presence of suitable habitats were used to deduce the presence or absence of such species based on authoritative tomes, scientific literature, field guides, atlases and data bases. The same approach was used for the desktop study of bird species expected. This can be done with a high level of confidence irrespective of season.

The probability of occurrences of mammal, birds and herpetofauna species was based on their respective geographical distributional ranges and the suitability of onsite habitats. In other words, *high* probability would be applicable to a species with a distributional range overlying the study site as well as the presence of prime habitat occurring on the study site. Another consideration for inclusion in this category is the inclination of a species to be common, i.e. normally occurring at high population densities.

Medium probability pertains to a species with its distributional range peripherally overlapping the study site, or required habitat on the site being sub-optimal. The size of the site as it relates to its likelihood to sustain a viable breeding population, as

well as its geographical isolation is also taken into consideration. Species categorized as *medium* normally do not occur at high population numbers, but cannot be deemed as rare.

A *low* probability of occurrence will mean that the species' distributional range is peripheral to the study site <u>and</u> habitat is sub-optimal. Furthermore, some species categorized as *low* are generally deemed to be rare.

6.3 Specific Requirements

During the visit the site was surveyed and assessed for the potential occurrence of Red Data and/or wetland-associated species such as Juliana's golden mole (*Neamblosomus juliana*), Highveld golden mole (*Amblysomus septentrionalis*), Rough-haired golden mole (*Chrysospalax villosus*), African marsh rat (*Dasymys incomtus*), Angoni vlei rat (*Otomys angoniensis*), Vlei rat (*Otomys irroratus*), White-tailed rat (*Mystromys albicaudatus*), a nember of shrews such as the Forest shrew (*Myosorex varius*), Southern African hedgehog (*Atelerix frontalis*), a number of bats such as the Short-eared trident bat (*Cloeotis percivali*), African clawless otter (*Aonyx capensis*), Spotted-necked otter (*Lutra maculicollis*), Marsh mongoose (*Atilax paludinosus*), Brown hyena (*Parahyaena brunnea*), etc.

Birds: To identify Red Data species likely to occur on the site and to express an opinion regarding their probable occurrence based of specific habitat requirements, based on the latest Red List assessments (BirdLife South Africa 2014, Taylor 2014).

Herpetofauna: The site was assessed for the potential occurrence of Red Data species in Limpopo Province (Alexander and Marais, 2007; Minter, *et al*, 2004, Du Preez & Carruthers, 2009 and Carruthers & Du Preez, 2011), such as: Giant bullfrogs (*Pyxicephalus adspersus*), striped harlequin Snake (*Homoroselaps dorsalis*); Swazi rock snake (*Lamprophis swazicus*); Transvaal quill-snouted snake (*Xenocalamas transvaalensis*); Eastwood's long-tailed seps (*Tetradactylus eastwoodae*); Soutpansberg flat lizard (*Platysaurus relictus*); Woodbush legless skink (*Acontophiops lineatus*); Muller's velvet gecko (*Homopholis mulleri*); Methuen's dwarf gecko (*Lygodactylus methueri*), Natal hinged tortoise (*Kinixys natalensis*) and the Southern African python (*Python natalensis*).

7. RESULTS

7.1 Mammals

Acocks (1988), Mucina and Rutherford (2006), Low & Rebelo (1996), Knobel and Bredenkamp (2006), SANBI & DEAT (2009) discuss the distinguishing plant associations of the study area in broad terms. It should be acknowledged that botanical geographers have made immense strides in defining plant associations (particularly assemblages denoted as vegetation units or veld types), whereas this cannot be said of zoologists. The reason is that vertebrate distributions are not very dependent on the minutiae of plant associations. Rautenbach (1978 & 1982) found that mammal assemblages can at best be correlated with botanically defined biomes, such as those by Low and Rebelo (1996 & 1998), and latterly by Mucina and Rutherford (2006) as well Knobel and Bredenkamp (2006). Hence, although the former's work has been superseded by the work of the latter two, the definitions of biomes are similar and both remain valid for mammals and are therefore recognized as a reasonable determinant of mammal distribution.

The local occurrences of mammals are, on the other hand, closely dependent on broadly defined habitat types, in particular terrestrial, arboreal (tree-living), rupiculous (rock-dwelling) and wetland-associated vegetation cover. It is thus possible to deduce the presence or absence of mammal species by evaluating the habitat types within the context of global distribution ranges. Sight records and information from residents or knowledgeable locals audit such deductions.

7.1.1 Mammal Habitat Assessment

Only two major habitat types are present on the study site, i.e. terrestrial and arboreal. Whereas a few weakly-developed seasonal drainage lines are present, these are incapable of sustaining moisture-reliant small mammal species. Here and there slight undulations of the valley floor have rocky protrusions (such as on substation Alternative 2 site), but in this instance these are also too isolated and too modest to provide nooks and crannies for discerning rupiculous mammals.

The terrestrial habitat is by far the most extensive. It is, however, been ecologically over-utilized by grazing and by regular fires and can thus only be rated as in a "Very Low" to "Low" conservation condition.

The arboreal habitat consists of mixed woodland. Trees are generally scattered and tree canopies scant. At places brush encroachment is evident, particularly by sickle bush. This habitat is therefore regarded as sub-optimal and its conservation status cannot be rated higher than "Low".

It is submitted that the poor conservation status of the terrestrial and arboreal habitats of the area in general and the wider study site in particular reflects negatively on both species richness and population densities. Especially endangered species are the first to surrender to environmental disorder.

7.1.2 Observed and Expected Mammal Species Richness

All charismatic mammals (like elephants, buffaloes, rhinos, lions, leopards, hyenas) have long since been extirpated for sport or to favour cattle farming. Mammal species reliant on rupiculous and wetlands / aquatic habitats have *a priori* been omitted from the list of potential occurrences in the district (Table 7.1.4.1).

It is concluded that 58 species of mammals are still part of the present-day mammal species assemblage on the six farms, or within one kilometre either side of the proposed power line route.

The presence of persistent species such as aardvark, porcupines, springhares, baboons, vervet monkeys, warthogs and kudus was not confirmed, but considering the extent of the district and the excellent connectivity, it can be assumed that they are at least occasional vagrants onto the site. Most of the species of the resident diversity (Table 7.1.4.1) are common and widespread (viz. scrub hares,

multimammate mice, pygmy mice, mongooses and others). Many of the species listed in Table 7.1.4.1 are robust (some with strong pioneering capabilities). The reason for their survival success is predominantly seated in their remarkable reproduction potential (viz. multimammate mice species capable of producing ca. 12 pups per litter at intervals of three weeks), and to a lesser extent their reticent and cryptic nature (scrub hares, genets and mongooses). It should, however, be emphasized that the species diversity (species richness super-imposed on population numbers) is low as result of the poor conservation index of the ground cover and the constraining effect of patches of unyielding compacted substrates.

Of note is the failure to record the presence of rodent moles. This ubiquitous rodent is listed as a possible resident, but its low prevalence can probably be related to the compacted nature of the substrate.

It is submitted that kudu, duiker and steenbok still occur at least occasionally on the site since immigration from the district is likely.

The small carnivores (mongooses and genets) are exceptionally reticent in habits, apart from having wide habitat tolerances. As a result they persist in areas in close association of human occupation as long as prey densities remain on sustainable levels.

The listed Vespertilionidae bats showed remarkable adaptivity by expanding their population numbers significantly by capitalizing on the roosting opportunities offered by manmade structures in the vicinity. Versper bats are more tolerate towards roost choice and it is more than likely that small colonies found roosting opportunities in the roofs of building on or near the site. The study site offers no caves or suitable structures answering to the exacting roosting requirements of cave-dwelling bats (Hipposideridae, Rhinolophidae, Nycteridae), but it is likely that they have roosts elsewhere and at times over fly the site.

The species richness is low for such an extensive area. That is ascribed to only two habitats available and a dismal quality of conservation that resulted in limited Red Data species displacements.

7.1.3 Red Listed Mammals

The short-snouted elephant shrew, the single-striped grass mouse, the Bushveld gerbil, the three shrews and the African weasel cited as "DD" in Table 7.1.4.1 are not necessarily endangered. These small mammals have not been adequately studied to provide quantitative field data to accurately assign a conservation ranking, and are thus as a precaution considered as 'Data Deficient'. Shrews, elephant shrews and weasels function at the apex of the food pyramid, which means that their population numbers are inevitably significantly lower than that of similar-sized herbivorous mammals and especially of their prey species. Because of the diet of these vociferous little insectivores / carnivores, they are furthermore not readily trapped with conventional bait or traps, which may mean that their numbers are underestimated. Results obtained with drift fences and pitfalls support the latter statement. Bushveld gerbils are inclined to display population explosions during periods of abundant resources and as such serve as a copious layer in the trophic

pyramid of small carnivores and raptors. However, this phenomenon is unlikely on the site discussed here as result of the unyielding nature of the substrate at places, thus unlikely to allow the construction of adequate burrows to house a fast increasing population. Obviously this impairment reflects negatively on the dynamics of the onsite ecological web.

Hedgehogs are 'Near Threatened' as result of interference by humans and their pets. Considering the size of the district it is considered possible that a small population of hedgehogs persist.

It is likely that whispering (or cave-dwelling) bats have found suitable daytime roosts in the district, be that deep caves or manmade structures such as abandoned mine adits. All cave dwelling bats (*Hipposideros*, *Nycteris* and *Rhinolophus* species) enter deep torpor during winter. If they are disturbed in their cave roosts they are forced out of torpor, and during the awakening they burn up accumulated fat serving as fuel for the torpor period. If such an interference is repeated too often these creatures are left without energy sources, either physiological or the absence of prey items for sustenance during winter, resulting is starvation. Hence their precarious conservation status.

It has been shown that brown hyenas roam over extensive areas, quite often close to human habitation. It must hence be accepted that occasional vagrants will roam onto the study site.

The SANBI website for Sekhukhune Mountainlands ecosystem lists Juliana's Golden Mole and Gunning's Golden Mole as regional residents. This claim is fiercely contested, at least on any of the development and adjunct areas *per se*.

No other Red Data or sensitive species are deemed present on the site, either since the site is too disturbed, falls outside the distributional ranges of some species, or does not offer suitable habitat(s).

7.1.4 Mammal Species Richness

Table 7.1.4.1: Mammal diversity. The species observed or deduced to occupy the site. (Systematics and taxonomy as proposed by Bronner et.al. [2003] and Skinner and Chimimba [2005]).

	SCIENTIFIC NAME	ENGLISH NAME
DD *	Elephantulus brachyrhynchus	Short-snouted elephant shrew
?	Orycteropus afer	Aardvark
	Lepus saxatilis	Scrub hare
	Cryptomys hottentotus	African mole rat
	Hystrix africaeaustralis	Cape porcupine
*	Pedetes capensis	Springhare
*	Paraxerus cepapi	Tree squirrel
*	Graphiurus murinus	Woodland dormouse
*	Acomys spinosissimus	Spiny mouse
DD *	Lemniscomys rosalia	Single-striped grass mouse

*	Rhabdomys pumilio	Four-striped grass mouse
*	Mus minutoides	Pygmy mouse
*	Mastomys natalensis	Natal multimammate mouse
*	Mastomys coucha	Southern multimammate mouse
?	Thallomys paedulcus	Acacia rat
?	Thallomys nigricauda	Black-tailed tree rat
*	Aethomys ineptus	Tete veld rat
DD*	Gerbilliscus leucogaster	Bushveld gerbil
*	Saccostomus campestris	Pouched mouse
*	Dendromus melanotis	
*	Dendromus mesomelas	Grey pygmy climbing mouse Brants' climbing mouse
*	Dendromus mystacalis	Chestnut climbing mouse
2	moholi	
		South African galago Chacma baboon
	Papio hamadryas	
DD *	Cercopithecus pygerythrus Suncus lixus	Vervet monkey Greater dwarf shrew
DD*	Crocidura cyanea	Reddish-grey musk shrew
DD*	Crocidura cyanea Crocidura hirta	Lesser red musk shrew
NT*	Atelerix frontalis	Southern African hedgehog
?	Epomophorus wahlbergi	Wahlberg's epauletted fruit bat
*	Taphozous mauritianus	Mauritian tomb bat
?	Sauromys petrophilus	Flat-headed free-tailed bat
*	Tadarida aegyptiaca	
NT?	Miniopterus schreibersii	Egyptian free-tailed bat Schreibers' long-fingered bat
*	Neoromicia capensis	Cape serotine bat
*	Scotophilus dinganii	African yellow house bat
*	Scotophilus viridis	Greenish yellow house bat
*	Nycteris thebaica	Egyptian slit-faced bat
NT*	Rhinolophus clivosus	Geoffroy's horseshoe bat
NT*	Rhinolophus cirvosus Rhinolophus darlingi	Darling's horseshoe bat
*	Rhinolophus simulator	Bushveld horseshoe bat
DD*	Hipposideros caffer	Sundevall's roundleaf bat
?	Proteles cristatus	Aardwolf
NT?	Parahyaena brunnea	Brown hyena
*	Felis silvestris	African wild cat
\checkmark	Genetta genetta	Small-spotted genet
	Genetta tigrina	SA large-spotted genet
	Cynictis penicillata	Yellow mongoose
	Galerella sanguinea	Slender mongoose
*	Mungos mungo	Banded mongoose
	Canis mesomelas	Black-backed jackal
DD?	Poecilogale albinucha	African weasel
	Ictonyx striatus	Striped polecat
	Phacochoerus africanus	Common warthog
	Tragelaphus strepsiceros	Kudu
	Sylvicapra grimmia	Common duiker
	Raphicerus campestris	Steenbok
V	Aepyceros melampus	Impala
	nitely there or have a high probab	

Definitely there or have a high probability to occur; Medium probability to occur based on ecological and distributional parameters;

? Low probability to occur based on ecological and distributional parameters.

Red Data species rankings as defined in Friedmann and Daly's S.A. Red Data Book/IUCN (World Conservation Union) (2004) are indicated in the first column: CR= Critically Endangered, En = Endangered, Vu = Vulnerable, LR/cd = Lower risk conservation dependent, LR/nt = Lower Risk near threatened, DD = Data Deficient. All other species are deemed of Least Concern.

7.2 Birds

7.2.1 Bird Habitat Assessment

Despite two different vegetation units being identified for the wider study area (Sekhukune Mountain or Plains Bushveld; Mucina & Rutherford 2006), the habitats at all sites considered were on the relatively flat valley floor of the Steelpoort River and had been variously degraded and/or transformed (Figs. 3-11). With vegetation structure rather than composition being predominant in estimating bird species composition, only two broad habitat types were considered, although they are in reality more extremes of a woody-grassy gradient rather than discrete habitat patches. Cognisance was also taken of surrounding, more natural and hillier features that might provide sources of some species (Figs. 3-11).

1. Wooded savanna. The least affected habitats on and around the sites investigated seemed to consist mainly of taller and denser stands of trees and shrubs (Figs. 8,11) than those more affected by burning and livestock grazing (Figs. 9,10) and/or random development (Figs. 3-5, 11). When such habitat was partially degraded, the size and canopy of woody plants decreased and the spacing increased (Figs. 7,9,10), ending up as low scattered shrubs (Figs. 9,10) or, in the more extreme cases, further degradation transforming the habitat to patches of aloes (Fig. 7) or entirely of grassland (Figs. 4,5).

2. Grassland. It seems unlikely that the study area originally supported many areas of exclusively grassland, except maybe along sections of the watercourses, but now patches have appeared where the woody cover has been removed. This seems to have occurred in efforts to encourage grazing (Figs. 9,10), mainly by the use of fire, or maybe where land was cleared for cultivation and has now fallen fallow (Figs. 4,5), in either case the dominance of grasses retained by the burning and grazing pressures where it has not otherwise reverting to more shrubby habitat.

7.2.2 Observed and Expected Bird Species Richness

Out of the 260-268 bird species recorded respectively during the SABAP2 and SABAP1 national bird atlas projects for the 2430CC (Kennedy's Vale) quarter-degree grid cell within which the site occurs, only 197 are expected to occur on and around the study sites(Harrison et al. 1997, www.sabap2.org.za; Table 7.2.2.1). One hundred and seven (54%) species are expected to have a high probability of occurrence, 61 (31%) a medium probability and 29 (15%) a low probability, which indicate the potential of the best habitats but the relatively poor condition of the remainder.

The two different habitat types that I distinguished are expected to support somewhat different species of birds (Table 7.2.2.1). Seventy-four generalist species (38%) are expected to use both habitat types, including the 15 species (7%) classed as aerial feeders and expected to range across all habitats when feeding, while of the remainder 91 species (46%) are expected to prefer the more wooded habitats and 32 species (16%) the more grassy habitats. Based on this total of 273 assessments of predicted habitat preference, wooded bushveld was potentially the richest and most distinctive habitat, predicted to be used by 166 (61%) of the expected species, compared to 107 (39%) for the grassy bushveld. The 15 aerial-feeding species are included within the above analysis, not only for all the habitats they range across when feeding, but also if there are terrestrial habitats that some might use for breeding. Obviously, the wooded habitats are supporting the greater proportion of the expected species.

Table 7.2.2.1: Bird species diversity observed and expected on and around the proposed sites for a substation and connecting power lines for the present and future chromium, vanadium and aluminium mines in the Steelpoort area, Mpulalanga (2430CC). Based on the national list and annotations of Birdlife South Africa (2011), sorted in the order of 'Roberts VII' (Hockey *et al.* 2005), with probability of occurrence and habitat preferences assessed after a site visit on 17 March 2014 and comparison with lists from SABAP 1&2 (Harrison *et al.*, 1997; www.sabap2.org).

Common English Name	e Scientific Name		tus Code e below)			oility of occu ee 5.4 above		Preferred Habitats (see 6.2 above)
, i i i i i i i i i i i i i i i i i i i		RD	S	Ε	High	Medium	Low	
Coqui Francolin	Peliperdix coqui					М		1
Crested Francolin	Dendroperdix sephaena				Н			1
Shelley's francolin	Scleroptila shelleyi						L	2
Natal Spurfowl	Pternistis natalensis						L	1
Swainson's Spurfowl	Pternistis swainsonii				н			1,2
Common Quail	Coturnix coturnix		NBM			М		2
Helmeted Guineafowl	Numida meleagris				н			1,2
Kurrichane Buttonquail	Turnix sylvaticus					М		2
Greater Honeyguide	Indicator indicator					М		1
Lesser Honeyguide	Indicator minor					М		1
Brown-backed Honeybird	Prodotiscus regulus					М		1
Bennett's Woodpecker	Campethera bennettii					М		1
Golden-tailed Woodpecker	Campethera abingoni						L	1
Cardinal Woodpecker	Dendropicos fuscescens				н			1
Bearded Woodpecker	Dendropicos namaquus					М		1
Yellow-fronted Tinkerbird	Pogoniulus chrysoconus				н			1
Acacia Pied Barbet	Tricholaema leucomelas				Н			1
Black-collared Barbet	Lybius torquatus					М		1
Crested Barbet	Trachyphonus vaillantii					М		1
Southern Yellow-billed Hornbill	Tockus leucomelas					М		1,2
African Grey Hornbill	Tockus nasutus				Н			1
African Hoopoe	Upupa africana				Н			1,2

Green Wood-hoopoe	Phoeniculus purpureus			Н			1
Common Scimitarbill	Rhinopomastus cyanomelas			Н			1
European Roller	Coracias garrulus	NT,NT	NBM			L	1,2
Lilac-breasted Roller	Coracias caudatus				м		1
Purple Roller	Coracias naevius					L	1
Woodland Kingfisher	Halcyon senegalensis		вм			L	1
Brown-hooded Kingfisher	Halcyon albiventris				М		1
Striped Kingfisher	Halcyon chelicuti					L	1
White-fronted Bee-eater	Merops bullockoides				М		1,2
Little Bee-eater	Merops pusillus			Н			1,2
European Bee-eater	Merops apiaster		B/NBM		м		2
Speckled Mousebird	Colius striatus			Н			1
Red-faced Mousebird	Urocolius indicus			Н			1
Jacobin Cuckoo	Clamator jacobinus		BM		М		1
Black Cuckoo	Cuculus clamosus		BM	Н			1
African Cuckoo	Cuculus gularis		BM			L	1
Klaas's Cuckoo	Chrysococcyx klaas		Din		М		1
Diderick Cuckoo	Chrysococcyx caprius		BM	Н			1,2
Burchell's Coucal	Centropus burchellii		Din		М		1,2
African Palm-Swift	Cypsiurus parvus			Н			Aerial
Alpine Swift	Tachymarptis melba		BM		М		Aerial
Common Swift	Apus apus		NBM		М		Aerial
African Black Swift	Apus barbatus			Н			Aerial
Little Swift	Apus affinis			Н			Aerial
White-rumped Swift	Apus caffer		вм	Н			Aerial
Purple-crested Turaco	Tauraco porphyreolophus					L	1
Grey Go-away-bird	Corythaixoides concolor			Н			1
Barn Owl	Tyto alba				М		1,2
African Scops-Owl	Otus senegalensis			Н			1
Spotted Eagle-Owl	Bubo africanus			Н			1,2
Pearl-spotted Owlet	Glaucidium perlatum			Н			1
Fiery-necked Nightjar	Caprimulgus pectoralis			Н			1,2
Rock Dove	Columba livia					L	1
Speckled Pigeon	Columba guinea					L	1
Laughing Dove	Streptopelia senegalensis			Н			1,2
Cape Turtle-Dove	Streptopelia capicola			Н			1,2
Red-eyed Dove	Streptopelia semitorquata				М		1
Emerald-spotted Wood-Dove	Turtur chalcospilos			Н			1
Namaqua Dove	Oena capensis					L	2
African Green-Pigeon	Treron calvus				М		1
Spotted Thick-knee	Burhinus capensis			Н			1,2
Three-banded Plover	Charadrius tricollaris				м		2
Blacksmith Lapwing	Vanellus armatus					L	2
Crowned Lapwing	Vanellus coronatus			Н			2
Black-shouldered Kite	Elanus caeruleus			Н			1,2
Yellow-billed Kite	Milvus aegyptius		BM	Н			1,2

White-backed Vulture	Gyps africanus	EN,EN				L	1,2
Cape Vulture	Gyps coprotheres	EN,VU				L	1,2
Black-chested Snake-Eagle	Circaetus pectoralis				м		1,2
Brown Snake-Eagle	Circaetus cinereus	-			м		1,2
African Harrier-Hawk	Polyboroides typus	-		Н			1
Lizard Buzzard		_		Н			1
	Kaupifalco monogrammicus	-		н			1,2
Gabar Goshawk	Melierax gabar	-		н			1
Shikra	Accipiter badius	-		н			1,2
Steppe Buzzard	Buteo buteo		NBM	11		L	1,2
Tawny Eagle	Aquila rapax	EN,LC		Н		L	1,2
Wahlberg's Eagle	Hieraaetus wahlbergi		BM	п	N4		2
Secretarybird	Sagittarius serpentarius	VU,VU			М		
Lesser Kestrel	Falco naumanni	-	NBM			L	2
Rock Kestrel	Falco rupicolus				M		1,2
Amur Falcon	Falco amurensis		NBM		М		1
Lanner Falcon	Falco biarmicus	VU,LC			М		1,2
Black-headed Heron	Ardea melanocephala			Н			2
Cattle Egret	Bubulcus ibis			Н			2
Hadeda Ibis	Bostrychia hagedash			Н			1,2
Abdim's Stork	Ciconia abdimii	NT,LC	NBM		М		2
White Stork	Ciconia ciconia		NBM			L	2
Black-headed Oriole	Oriolus larvatus				М		1
Fork-tailed Drongo	Dicrurus adsimilis			Н			1
African Paradise-Flycatcher	Terpsiphone viridis				М		1
Brubru	Nilaus afer			Н			1
Black-backed Puffback	Dryoscopus cubla			Н			1
Black-crowned Tchagra	Tchagra senegalus			Н			1
Brown-crowned Tchagra	Tchagra australis			Н			1
Southern Boubou	Laniarius ferrugineus				М		1
Crimson-breasted Shrike	Laniarius atrococcineus			Н			1
Orange-breasted Bush-Shrike	Chlorophoneus sulfureopectus			Н			1
Grey-headed Bush-Shrike	Malaconotus blanchoti			Н			1
White-crested Helmet-Shrike	Prionops plumatus			Н			1
Retz's Helmet-Shrike	Prionops retzii					L	1
Chinspot Batis	Batis molitor			Н			1
Pied crow	Corvus albus	_		Н			1,2
White-necked Raven	Corvus albicollis	_				L	2
Red-backed Shrike	Lanius collurio	_	NBM	Н			1,2
Lesser Grey Shrike	Lanius minor		NBM	Н			1,2
Common Fiscal	Lanius collaris					L	2
Magpie Shrike	Corvinella melanoleuca			Н			1
Black Cuckooshrike	Campephaga flava				М		1
Grey Penduline-Tit	Anthoscopus caroli				М		1
Southern Black Tit	Parus niger			н			1
	-				м		1
Ashy Tit	Parus cinerascens						Aerial

Barn Swallow	Hirundo rustica	NBM		Н			Aerial
Pearl-breasted Swallow	Hirundo dimidiata				м		Aerial,1,2
Greater Striped Swallow	Cecropis cucullata	BM		Н			Aerial
Lesser Striped Swallow	Cecropis abyssinica	BM		Н			Aerial
Red-breasted Swallow	Cecropis semirufa	5		Н			Aerial
Rock Martin	Hirundo fuligula				м		Aerial
Common House-Martin	Delichon urbicum	NBM			м		Aerial
Black Saw-wing	Psalidoprocne holomelaena	NDIVI				L	Aerial
				Н		_	1
Dark-capped Bulbul	Pycnonotus tricolor				м		1
Sombre Greenbul	Andropadus importunus			Н			1
Long-billed crombec	Sylvietta rufescens				м		1
Yellow-bellied Eremomela	Eremomela icteropygialis			н			1
Burnt-necked Eremomela	Eremomela usticollis					L	2
Broad-tailed Warbler	Schoenicola brevirostris						
Olive-tree Warbler	Hippolais olivetorum	NBM				L	1
Icterine Warbler	Hippolais icterina	NBM			М		1
Willow Warbler	Phylloscopus trochilus	NBM		Н			1
Arrow-marked Babbler	Turdoides jardineii			Н			1
Chestnut-vented Tit-Babbler	Sylvia subcaerulea			Н			1
Garden Warbler	Sylvia borin	NBM		Н			1
Cape White-eye	Zosterops capensis		(*)	Н			1
Rattling Cisticola	Cisticola chiniana			Н			1,2
Croaking Cisticola	Cisticola natalensis					L	2
Neddicky	Cisticola fulvicapilla			Н			1
Zitting Cisticola	Cisticola juncidis				М		2
Tawny-flanked Prinia	Prinia subflava			Н			1,2
Bar-throated Apalis	Apalis thoracica			Н			1
Yellow-breasted Apalis	Apalis flavida				М		1
Grey-backed Camaroptera	Camaroptera brevicaudata			Н			1
Rufous-naped Lark	Mirafra africana			Н			2
Sabota Lark	Calendulauda sabota			Н			1,2
Groundscraper Thrush	Psophocichla litsitsirupa			Н			1.2
Kurrichane Thrush	Turdus libonyanus			Н			1
Marico flycatcher	Bradornis mariquensis			Н			1,2
Southern Black flycatcher	Melaenornis pammelaina			Н			1
Fiscal Flycatcher	Sigelus silens		(*)		М		1,2
Spotted flycatcher	Muscicapa striata	NBM		Н			1
Cape Robin-Chat	Cossypha caffra			Н			1
White-throated Robin-Chat	Cossypha humeralis				М		1
White-browed Scrub-Robin	Erythropygia leucophrys			Н			1,2
African StoneChat	Saxicola torquatus				м		2
Familiar Chat	Cercomela familiaris			Н			1,2
Mocking cliff-Chat	Thamnolaea cinnamomeiventris					L	1
Red-winged Starling	Onychognathus morio				м		1,2
Cape Glossy Starling	Lamprotornis nitens			Н			1,2
Violet-backed Starling	Cinnyricinclus leucogaster				м		1

Red-billed Oxpecker	Buphagus erythrorhynchus		Н			1,2
Amethyst Sunbird	Chalcomitra amethystina		н			1,2
White-bellied Sunbird	Cinnyris talatala		Н			1,2
Marico Sunbird	Cinnyris mariquensis			М		1
White-browed Sparrow-Weaver	Plocepasser mahali		Н			1,2
Lesser Masked-Weaver	Ploceus intermedius			М		1
Southern Masked-Weaver	Ploceus velatus		Н			1,2
Village Weaver	Ploceus cucullatus			М		1
Red-billed Quelea	Quelea quelea		Н			1,2
Southern Red Bishop	Euplectes orix			М		2
Fan-tailed Widowbird	Euplectes axillaris			М		2
White-winged Widowbird	Euplectes albonotatus		Н			2
Red-collared Widowbird	Euplectes ardens			М		2
Thick-billed Weaver	Amblyospiza albifrons			М		1,2
Orange-breasted Waxbill	Amandava subflava				L	2
Red-headed Finch	Amadina erythrocephala			М		1,2
Cut-throat Finch	Amadina fasciata		Н			1
Common Waxbill	Estrilda astrild		Н			2
Violet-eared Waxbill	Uraeginthus granatinus			М		1,2
Blue Waxbill	Uraeginthus angolensis		Н			1,2
Green-winged Pytilia	Pytilia melba		Н			1
Red-billed Firefinch	Lagonosticta senegala			М		1
Jameson's Firefinch	Lagonosticta rhodopareia		Н			1
Bronze Mannikin	Spermestes cucullata		Н			1,2
Pin-tailed Whydah	Vidua macroura		Н			1,2
Long-tailed Paradise-Whydah	Vidua paradisaea			М		1,2
Shaft-tailed Whydah	Vidua regia				L	1,2
Village Indigobird	Vidua chalybeata			М		1
Purple Indigobird	Vidua purpurascens				L	1
House Sparrow	Passer domesticus	I.	н			1,2
Cape Sparrow	Passer melanurus		Н			1
Southern Grey-headed Sparrow	Passer diffusus		Н			1
African Pipit	Anthus cinnamomeus		Н			2
Plain-backed Pipit	Anthus leucophrys		Н			2
Buffy Pipit	Anthus vaalensis			М		2
Yellow-fronted Canary	Crithagra mozambica		Н			1,2
Black-throated Canary	Crithagra atrogularis		Н			1,2
Streaky-headed Seedeater	Crithagra gularis		н			1,2
Cinnamon-breasted Bunting	Emberiza tahapisi		н			2
Cape Bunting	Emberiza capensis				L	2
Golden-breasted Bunting	Emberiza flaviventris		Н			1

Red Status	Status in south Africa (S)	Endemism in South Africa (E)
NA = Not Assessed	BM = breeding migrant	Endemism in South Africa (E) (not southern Africa as in
LC = Least Concern	NBM = non-breeding migrant	field guides)
NT = Near-Threatened	V = vagrant	* = endemic

VU = Vulnerable	I = introduced	
EN = Endangered	R = rare	(*) = near endemic (i.e. ~70% or more of population in RSA)
CR = Critically Endangered	PRB = probable rare breeder	B* = breeding endemic
EX = Extinct Regionally	RB = rare breeder	B(*) = breeding near endemic
NR = Not Recognised	RV = rare visitor	W* = winter endemic
Red Status is from <i>The Eskom</i> Red Data Book of Birds of South		

Africa, Lesotho and Swaziland,

Taylor (2014).

7.2.3 Red Listed Birds

Threatened species are included on the list of expected species if they have been previously recorded and/or are suspected to occur in the study area, regardless of the probability of their occurrence, so that, based on the Precautionary Principle, they are included even if they have a low probability. Based on a preview of the revised Red Data list of South African birds by BirdLife South Africa (BirdLife South Africa 2014, Taylor 2014), only seven species, the Near Threatened European Roller and Abdim's Stork, the Vulnerable Secretarybird and Lanner Falcon, and the Endangered White-backed and Cape Vultures, and Tawny Eagle, might make use of the types of habitat on site. The roller, eagle and two vulture species are indeed expected to have a low probability of occurrence, since the quality of the habitat and extent of the site is not in the core of their range or expected to provide important sources of food. The reduced ground cover is expected to be more attractive to the Secretarybird and stork, since they forage on the ground, and the falcon is expected to breed in the surrounding hills and so more likely to visit the area when hunting for its predominantly avian prey, which is why they are expected to have a medium probability of occurrence.

Under the previous listings (Barnes 2000), nine threatened Red Data species were reported for the 2430CC grid cell under SABAP 1, with two additional species more recently reported under SABAP 2. In addition to the species already expected on site above, Half-collared Kingfisher, Black Stork, Lesser Kestrel and Red-billed Oxpecker have been omitted because they are no longer classified as threatened. None of the bird species of special concern listed for the Sekhukune Mountains ecosystem (MP 9) are expected on or around the sites due to unsuitable habitat (Blue Crane, Blue Korhaan, Grey Crowned Crane, Rudd's Lark, Southern Ground Hornbill, Wattled Crane, Yellowbreasted Pipit), except for the Cape Vulture mentioned above.

7.2.4 Bird Species Richness

The habitats on and around these substation and power line sites offer patches of natural bushveld, whose mix of woody and grassy components generally support a high diversity of bird species, probably augmented by others from the different vegetation types nearby on the hiller terrain, and hence the expected list of 197 species. Even the more degraded areas offer more either open or monotonous aspects of the vegetation that attract their own suite of species, but the overall degraded status of the area is likely to eliminate a number of more specialised species and to only support the existing species at relatively low densities.

Despite the diverse avifauna expected, only seven threatened species are expected, and for none of these is the relatively small footprint of the developments likely to be important in their conservation. Of the proposed developments, the power lines and their servitudes are expected to have the greatest potential impact for birds, providing high perches where none were previously available (which may be used for hunting, roosting or nesting with different ecological effects), and introducing the risk of in-flight collisions (most dangerous for larger species that regular fly lower down, but which can be mitigated). The substation, wherever it is placed, will completely transform any natural habitat but only over a relatively small footprint.

7.3 Herpetofauna

7.3.1 Herpetofauna Habitat Assessment

Occurrences of reptiles and amphibians are closely dependent on broadly defined habitat types, in particular terrestrial, arboreal (tree-living), rupiculous (rock-dwelling) and wetland / aquatic environments. It is thus possible to deduce the presence or absence of reptile and amphibian species by evaluating the habitat types within the context of specific global distributional ranges.

From a herpetological habitat perspective, it was concluded that two of the four major habitats are present on the three substation sites as well as the routes of the power lines, namely terrestrial and arboreal habitat. Here and there slight undulations of the valley floor have rocky protrusions (such as on substation Alternative 2). Man-made structures simulating a rupiculous habitat are present on alternative 1 of the study site. There are a few weakly-developed seasonal drainage lines present near some of the study sites but these fail to meet the requirements of moisture-reliant reptiles and amphibia.

A few termitaria were recorded. Moribund termitaria normally provide ideal retreats for certain reptiles and amphibians. Accordingly, it is postulated that these are structures are utilized and that reptile and amphibian diversity and population density of the study site is consequently higher. Grasslands on the site were generally burned and heavily grazed in the past and are thus ecologically disturbed (Fig. 11). However, during the time of the site visit the basal cover was lush in some places (Fig. 6, grasslands on Alternative 1 for the substation) due to the good rains earlier and can be expected to provide adequate nourishment and cover for small terrestrial herpetofauna.

The indigenous trees provide ample habitat for arboreal species, while the dead logs provide shelter and food for some herpetofauna. Natural arboreal habitat is comprised of Aloes and indigenous *Acacia* trees in various stages of their development and of sickle bush stands. The larger *Acacia* trees may offer refuge to tree-living reptiles like Tree Agamas and Flap-neck Chameleons.

Except for slight undulations of the valley floor that may have rocky protrusions (such as on substation Alternative 2), no natural rupiculous habitat is present on the three

study sites. Man-made rupiculous habitat exists in the substation at alternative 1. These man-made structures offer nooks and crannies as refuge for common rupiculous herpetofauna.

There are a few weakly-developed seasonal drainage lines westerly to the Steelpoort or Dwars Rivers, but these are outside of the study site (Fig. 3). These drainage lines are incapable of sustaining moisture-reliant herpetofauna with the exception of some frog species. However they may during heavy rains play an important role as distribution corridors from larger permanent water bodies like the Steelpoort River and the Dwars River.

Connectivity with surrounding properties is excellent and good opportunities for migration exist. Some of the surrounding properties are game-fenced, but these do not obstruct herpetofaunal migration.

7.3.2 Observed and Expected Herpetofauna Species Richness

It is concluded that 67 reptile species and 22 frog species occur on the study site (Table 7.3.4.1), but no occurrences were confirmed.

The American red-eared terrapin (*Trachemys scripta elegans*) and the Brahminy blind snake (*Ramphotyphlops braminus*) are the only two feral reptile species known to occur in South Africa (De Moor and Bruton, 1988; Picker and Griffiths, 2011). Only a few populations are known in South Africa and they are not expected to occur on a site as remote as this.

The species assemblage is typical of what can be expected of an open woodland habitat that is severely disturbed but still with sufficient habitat to sustain populations. Most of the species of the resident diversity (Table 7.3.4.1) are fairly common and widespread (viz., Van Son's thick-toed gecko, flap-neck chameleon, brown house snake, mole snake, montane speckled skink, rainbow skink, rock monitor, guttural toad, common caco and red toad).

7.3.3 Red Listed Herpetofauna

The three smaller substation study sites and the servitude routes fall outside the natural range of the striped harlequin snake, Swazi rock snake, Transvaal quill-snouted snake, Eastwood's long-tailed seps, Soutpansberg flat lizard, Woodbush legless skink, Muller's velvet gecko, Methuen's dwarf gecko and Natal hinged tortoise. It is thus concluded that these species are absent on the study site. Eastwood's long-tailed seps is furthermore officially extinct.

The striped harlequin snake has not been recorded on this quarter degree square (TVL Museum records). Few moribund termitaria, where this species is most likely to take refuge, are present on the study site. It is very difficult to confirm whether this cryptic snake is present at any study site, but it is most unlikely to occur on this particular study site.

The study site falls inside the distributional range of the Southern African python. Because of the extensive size and diverse habitats and sub-habitats of the study site and adjoining areas, the Southern African python can be expected on the study site. According to Bradley (1990), Southern African pythons favour moist, rocky, wellwooded valleys, plantations or bush country and seldom if ever stray far from permanent water (such as the Steelpoort River). The overall study area thus provides suitable habitat for the Southern African python, although the three substation sites are far too small to support a viable population (it is estimated that a single python needs at least a 100ha area to forage). The occasional Southern African Python may thus occasionally venture onto one of the three substation sites or on the ultimately densely vegetated power line servitudes.

No potential breeding site for the giant bullfrog is present on any of the three study sites. The three substation sites consist of sandy soil and are suitable for occurrences when considering feeding and aestivation. It is essential that the soil be suitable for burrowing on a daily basis during the short activity period at the beginning of the rainy season and for deeper retreats during the resting periods. Considering the size of the three smaller substation sites and that no breeding sites for bullfrogs are found on or near any of these or in sample points along the servitude routes, the possibility of giant bullfrogs occurring on the study site is regarded very slim.

It is important to note that in the latest literature (Measey (ed.) 2011 and Carruthers & Du Preez 2011), the giant bullfrog's conservation status in South Africa has officially been upgraded from "Near Threatened" (Minter *et al*, 2004) to "Least Concern".

7.3.4 Herpetofauna Species Richness

Table 7.3.4.1: Reptile and Amphibian diversity. The species observed or deduced to occupy the site. Systematic arrangement and nomenclature according to Branch (1998), Alexander and Marais (2007), Minter, *et.al* (2004) & Du Preez and Carruthers (2009).

	SCIENTIFIC NAME	ENGLISH NAME
	CLASS: REPTILIA	REPTILES
	Order: TESTUDINES	TORTOISES & TERRAPINS
	Family: Pelomedusidae	Side-necked Terrapins
?	Pelomedusa subrufa	Marsh or Helmeted Terrapin
?	Pelusios sinuatus	Serrated Hinged Terrapin
	Family: Testudinidae	Tortoises
	Stigmochelys pardalis	Leopard Tortoise
?	Kinixys lobatsiana	Lobatse Hinged Tortoise
	Order: SQUAMATA	SCALE-BEARING REPTILES
	Suborder:LACERTILIA	LIZARDS
	Family: Gekkonidae	Geckos
	Pachydactylus affinis	Transvaal Thick-toed or Transvaal Gecko
	Pachydactylus vansoni	Van Son's Thick-toed Gecko
	Hemidactylus mabouia	Moreau's Tropical House Gecko
	Lygodactylus capensis	Cape Dwarf Gecko

	Family: Agamidae	Agamas
*	Agama aculeate	Ground Agama
?	Agama atra	Southern Rock Agama
	Acanthocercus atricollis	Southern Tree Agama
	Family:Chamaeleonidae	Chameleons
	Chamaeleo dilepis	Flap-neck Chameleon
	Family: Amphisbaenidae	Worm Lizards
?	Monopeltis infuscate	Dusky Spade-snouted Worm Lizard
	Family: Scincidae	Skinks
	Trachylepis capensis	Cape Skink
\checkmark	Trachylepis punctatissima	Montane Speckled Skink
	Trachylepis varia	Variable Skink
	Trachylepis margaritifer	Rainbow Skink
	Panaspis wahlbergii	Wahlberg's Snake-eyed Skink
?	Acontias gracilicauda	Thin-tailed Leggless Skink
?	Scelotes mirus	Montane Dwarf burrowing Skink
	Family:Lacertidae	Old World Lizards or Lacertids
?	Pedioplanis lineoocellata	Spotted Sand Lizard
?	Nucras ornata	Ornate Sandveld Lizard
?	Nucras holubi	Holub's Sandveld Lizard
?	Ichnotropis squamulosa	Common Rough-scaled Lizard
	Family: Gerrhosauridae	Plated Lizards
?	Gerhosaurus flavigularis	Yellow-throated Plated Lizard
	Family: Cordyidae	
?	Platysaurus orientalis	Sekukhune Flat Lizard
?	Cordylus vittifer	Transvaal Girdled Lizard
	Family: Varanidae	Monitors
	Varanus albigularis	Rock Monitor
?	Varanus niloticus	Water Monitor
	Suborder: SERPENTES	SNAKES
	Family: Typhlopidae	Blind Snakes
?	Typhlops bibronii	Bibron's Blind Snake
?	Rhinotyphlops lalandei	Delalande's Beaked Blind Snake
	Family: Leptotyphlopidae	Thread Snakes
*	Leptotyphlops conjunctus	Cape Thread or Worm Snake
*	Leptotyphlops scutifrons	Peter's Thread or Worm Snake
	Family: Pythonidae	Pythons
Vu√	Python natalensis	Southern African Python
	Family: Atractaspididae	African burrowing Snakes
?	Atractapis bibronii	Southern Stiletto Snake
?	Aparallactus capensis	Cape or Black-headed Centipede Eater
*		Natal Purple-glossed Snake
	Ambiyodipsas concolor	
2	Amblyodipsas concolor Homoroselaps lacteus	
?	Homoroselaps lacteus	Spotted Harlequin Snake
	Homoroselaps lacteus Family: Colubridae	Spotted Harlequin Snake Typical Snakes
? ? √	Homoroselaps lacteus Family: Colubridae Lycodonomorphus rufulus	Spotted Harlequin Snake Typical Snakes Common Brown Water Snake
?	Homoroselaps lacteus Family: Colubridae Lycodonomorphus rufulus Boaedon capensis	Spotted Harlequin Snake Typical Snakes
? √	Homoroselaps lacteus Family: Colubridae Lycodonomorphus rufulus Boaedon capensis Lamprophis inornatus	Spotted Harlequin Snake Typical Snakes Common Brown Water Snake Brown House Snake Olive House Snake
?	Homoroselaps lacteus Family: Colubridae Lycodonomorphus rufulus Boaedon capensis	Spotted Harlequin Snake Typical Snakes Common Brown Water Snake Brown House Snake

Mehelya capensis	Southern or Cape File Snake
	Common Slug Eater
	Mole Snake
	Sundevall's Shovel-snout
	Spotted Skaapsteker
	Striped Skaapsteker
	Dwarf Whip Snake
	Short-snouted Grass or Sand Snake
	Crossed Whip Snake
	Eastern Green Snake
	Green Water Snake
	Spotted Bush Snake
	Common or Rhombic Egg Eater
	Herald Snake
	Common Tiger Snake
	Boomslang
	Cobras, Mambas and Others
	Sundevall's Garter Snake
	Shield Cobra
	Snouted Cobra
,	Mozambique Spitting Cobra Black Mamba
	Adders
	Rhombic Night Adder
Brits arietans	Puff Adder
CLASS: AMPHIBIA	AMPHIBIANS
Order: ANURA	FROGS
Family: Pipidae	Clawed Frogs
Xenopus laevis	Common Platanna
Family: Breviceptidae	Rain Frogs
	Bushveld Rain Frog
Family: Bufonidae	Toads
Amietaophrynus gutturalis	Guttural Toad
Amietaophrynus rangeri	Raucous Toad
Amietaophrynus rangeri Amietaophrynus maculatus	Raucous Toad Flat-backed Toad
Amietaophrynus maculatus	
	Flat-backed Toad
Amietaophrynus maculatus Amietaophrynus garmani	Flat-backed Toad Eastern Olive Toad Northern Pygmy Toad Red Toad
Amietaophrynus maculatus Amietaophrynus garmani Poyntonophrynus fenoulheti	Flat-backed Toad Eastern Olive Toad Northern Pygmy Toad
Amietaophrynus maculatus Amietaophrynus garmani Poyntonophrynus fenoulheti Schismaderma carens	Flat-backed Toad Eastern Olive Toad Northern Pygmy Toad Red Toad
Amietaophrynus maculatusAmietaophrynus garmaniPoyntonophrynus fenoulhetiSchismaderma carensFamily: Hyperoliidae	Flat-backed Toad Eastern Olive Toad Northern Pygmy Toad Red Toad Reed Frogs
Amietaophrynus maculatusAmietaophrynus garmaniPoyntonophrynus fenoulhetiSchismaderma carensFamily: HyperoliidaeKassina senegalesis	Flat-backed Toad Eastern Olive Toad Northern Pygmy Toad Red Toad Reed Frogs Bubbling Kassina
Amietaophrynus maculatusAmietaophrynus garmaniPoyntonophrynus fenoulhetiSchismaderma carensFamily: HyperoliidaeKassina senegalesisHyperolius mamoratusFamily: Microhylidae	Flat-backed Toad Eastern Olive Toad Northern Pygmy Toad Red Toad Reed Frogs Bubbling Kassina Painted Reed Frog
Amietaophrynus maculatusAmietaophrynus garmaniPoyntonophrynus fenoulhetiSchismaderma carensFamily: HyperoliidaeKassina senegalesisHyperolius mamoratus	Flat-backed Toad Eastern Olive Toad Northern Pygmy Toad Red Toad Reed Frogs Bubbling Kassina Painted Reed Frog Rubber Frogs
Amietaophrynus maculatusAmietaophrynus garmaniPoyntonophrynus fenoulhetiSchismaderma carensFamily: HyperoliidaeKassina senegalesisHyperolius mamoratusFamily: MicrohylidaePhrynomantis bifasciatus	Flat-backed Toad Eastern Olive Toad Northern Pygmy Toad Red Toad Bubbling Kassina Painted Reed Frog Rubber Frogs Banded Rubber Frog
Amietaophrynus maculatusAmietaophrynus garmaniPoyntonophrynus fenoulhetiSchismaderma carensFamily: HyperoliidaeKassina senegalesisHyperolius mamoratusFamily: MicrohylidaePhrynomantis bifasciatusFamily PhrynobatrachidaePhrynobatrachidae	Flat-backed Toad Eastern Olive Toad Northern Pygmy Toad Red Toad Reed Frogs Bubbling Kassina Painted Reed Frog Rubber Frogs Banded Rubber Frog Puddle Frog Snoring Puddle Frog
Amietaophrynus maculatusAmietaophrynus garmaniPoyntonophrynus fenoulhetiSchismaderma carensFamily: HyperoliidaeKassina senegalesisHyperolius mamoratusFamily: MicrohylidaePhrynomantis bifasciatusFamily PhrynobatrachidaePhrynobatrachus natalensisFamily Ptychadenidae	Flat-backed Toad Eastern Olive Toad Northern Pygmy Toad Red Toad Reed Frogs Bubbling Kassina Painted Reed Frog Rubber Frogs Banded Rubber Frog Puddle Frog Snoring Puddle Frog Grass Frogs
Amietaophrynus maculatusAmietaophrynus garmaniPoyntonophrynus fenoulhetiSchismaderma carensFamily: HyperoliidaeKassina senegalesisHyperolius mamoratusFamily: MicrohylidaePhrynomantis bifasciatusFamily PhrynobatrachidaePhrynobatrachus natalensisFamily PtychadenidaePtychadena porosissima	Flat-backed Toad Eastern Olive Toad Northern Pygmy Toad Red Toad Reed Frogs Bubbling Kassina Painted Reed Frog Rubber Frogs Banded Rubber Frog Puddle Frog Snoring Puddle Frog Grass Frogs Striped Grass Frog
Amietaophrynus maculatusAmietaophrynus garmaniPoyntonophrynus fenoulhetiSchismaderma carensFamily: HyperoliidaeKassina senegalesisHyperolius mamoratusFamily: MicrohylidaePhrynomantis bifasciatusFamily PhrynobatrachidaePhrynobatrachus natalensisFamily Ptychadenidae	Flat-backed Toad Eastern Olive Toad Northern Pygmy Toad Red Toad Reed Frogs Bubbling Kassina Painted Reed Frog Rubber Frogs Banded Rubber Frog Puddle Frog Snoring Puddle Frog Grass Frogs
	Duberria lutrixPseudaspis canaProsymna sundevalliiPsammophylax rhombeatusPsammophylax tritaeniatusPsammophis angolensisPsammophis brevirostrisPsammophis cruciferPhilothamnus natalensisPhilothamnus natalensisPhilothamnus semivariegatusDasypeltis scabraCrotaphopeltis hotamboeiaTelescopus semiannulatusDispholidus typusFamily: ElapidaeElapsoidea sunderwalliiAspidelaps sculatusNaja annuliferaNaja mossambicaDendroaspis polylepisFamily: ViperidaeCausus rhombeatusBrits arietansCLASS: AMPHIBIAOrder: ANURAFamily: PipidaeXenopus laevisFamily: BufonidaeAmietaophrynus gutturalis

?	Strongylopus fasciatus	Striped Stream Frog		
?	Strongylopus grayii	Clicking Stream Frog		
\checkmark	Cocosternum boettgeri	Boettger's Caco or Common Caco		
NT?	Pyxicephalus adspersus	Giant Bullfrog		
?	Tomopterna cryptotis	Tremolo Sand Frog		
?	Tomopterna natalensis	Natal Sand Frog		
?	Tomopterna tandy	Tandy's Sand Frog		

 $\sqrt{}$ Definitely there or have a *high* probability of occurring;

* Medium probability of occurring based on ecological and distributional parameters;

? Low probability of occurring based on ecological and distributional parameters.

Red Data species rankings as defined in Branch, The Conservation Status of South Africa's threatened Reptiles': 89 - 103.In:- G.H.Verdoorn & J. le Roux (editors), 'The State of Southern Africa's Species (2002) and Minter, *et.al*, Atlas and Red Data Book of the Frogs of South Africa, Lesotho and Swaziland (2004) are indicated in the first column: CR= Critically Endangered, En = Endangered, Vu = Vulnerable, NT = Near Threatened, DD = Data Deficient. All other species are deemed of Least Concern.

8. FINDINGS AND POTENTIAL IMPLICATIONS

In spite of a rural character interspersed with mining activities, the general area targeted for the construction of a new substation and associated high tension power lines has been ecologically degraded and its conservation status cannot be regarded to be any better than "Low". It is furthermore judged that its ecological health is in a slow downward cycle of disrepair, given the obvious disregard for range management practices. This scenario can be remedied with progressive conservation measures, but that option falls outside the jurisdiction of ESKOM and the expected footprint of its developments. According to the C-plan of Mpumalanga the new substation will be located in an area of "No Concern" or "No Natural Habitat Remaining" (Fig. 13).

From a vertebrate perspective, none of the three substation sites contains ecologically sensitive areas or utilities. Of the three proposed sites for the substation, Site 1 is deemed marginally the best. This opinion is based on the fact that this area has already been transformed into secondary grassland. However, no objection will be raised should Site 2 or 3 is favoured, since the environment on these too has also been compromised. It follows that the lengths of the corridors for the power lines will be of no importance and therefore need not be taken in consideration.

The route(s) of the new power line(s) are planned to be as ecologically benign as possible. Mountain slopes of > 5° are avoided (Fig. 1), no wetlands will be affected and wherever possible servitudes will be shared with other utilities. Figure 13 illustrates that over most of its length the power lines will be in areas of "No Concern" or "No Natural Habitat Remaining", with only small sectors in areas regarded as "Highly Significant" or "Important and Necessary". Of note, however, is our perception that the resolution of the C-plan is very coarse. It is submitted that the new power lines will result in a more noticeable effect on the ecological functioning within the servitude and adjoining areas since deforestation and fire prevention can

be expected to favour rank grasslands that in turn will numerically benefit common terrestrial vertebrates reliant on good cover and nourishment. Although it should be admitted that this scenario would be unnatural it should positively influence the food chain within the home ranges of local raptors and small carnivores.

8.1 Impact Assessment

<u>Species richness</u>: The species richness on the campus of the Senakangwedi B substation will be displaced but that will be no more than a very localized and insignificant event.

<u>Endangered species</u>: Considering the insignificant extent of the substation campus and the relatively narrow and linear servitude co-incidentally transformed towards rank grassland, it is not expected that any extant endangered species' conservation ranking will be put at risk.

<u>Sensitive species and/or areas (Conservation ranking)</u>: Other than endangered species, no sensitive species or sensitive areas are flagged.

<u>Habitat(s) quality and extent</u>: Relatively speaking the intended development will not substantially change the reigning ecological character of the general area. The projected swath of grassland in the power line servitudes can be seen as a positive biodiversity development (albeit unnatural).

<u>Impact on species richness and conservation</u>: It is contended that the proposed development will not significantly impact negatively on the species assemblages and conservation of the general area.

<u>Connectivity</u>: Unimpaired by human interference.

Management recommendation: Nil.

General: Nil.

8.2 Potential Impacts

Loss of exotic species, declared weeds and invader plants

Nature of	Extent	Duration	Probability	Intensity	Significance
Impact					
Nil	Nil	Nil	Nil	Nil	Nil

It is an indication of the rural character of the general area targeted for the development that a low incidence of exotic plants is recorded.

• Loss of ecological sensitive and important vegetation units

Nature of	Extent	Duration	Probability	Intensity	Significance
Impact					
Nil	Nil	Nil	Nil	Nil	Nil

When expressed as vertebrate habitats, no ecological sensitive or important vegetation units are deemed present on the site. The power lines will be routed as much as possible through environmentally benign areas (Figs. 1 & 13) whereas intrusions into "Important and Necessary" or "Highly Significant" areas are limited and unavoidable.

 Loss of 	ecosystem	n function (e.	g. reduction i	n water quality	, soil pollution)

Nature of Impact	Extent	Duration	Probability	Intensity	Significance
Nil	Nil	Nil	Nil	Nil	Nil

Ecosystem function loss will be limited to the small and subscribed area for the Senakangwedi B substation itself. Ecosystem function along the servitude may become altered but that will not necessary represent a loss.

• Loss of faunal habitat

Nature of	Extent	Duration	Probability	Intensity	Significance
Impact					
Nil	Nil	Nil	Nil	Nil	Nil

Loss of faunal habitat on the substation terrain will be negligible. It is contended that faunal habitat for terrestrial fauna may actually improve once the power lines are operational and servitudes are managed for fires and scrub intrusions.

• Loss/displacement of threatened or protected fauna

Nature of Impact	Extent	Duration	Probability	Intensity	Significance
Nil	Nil	Nil	Nil	Nil	Nil

Potential displacements of Red Data vertebrate species will be limited to the substation terrain and possibly the servitude. That is regarded as insignificant.

8.3 Impact Assessment Criteria

The possible impacts, as described in the next section, were assessed based on the following determination of impact significance:

The Significance of the impact is calculated as follows

Significance = Consequence (Magnitude+ Duration+ Extent + Reversibility) X Probability

wherein the following meaning applies:

- The *Magnitude* of the impact is quantified as either:
 - Low: Will cause a low impact on the environment;
 - Moderate: Will result in the process continuing but in a controllable manner;
 - High: Will alter processes to the extent that they temporarily cease; and
 - Very High: Will result in complete destruction and permanent cessation of processes.
- *Reversibility/ Replaceability.* This refers to the degree to which the impact can be reversed or the lost resource can be replaced.
- The *Duration* (Exposure) which indicates whether:
 - The impact will be of an immediate nature;
 - The impact will be of a short tem (Between 0-5 years);
 - The impact will be of medium term (between 5-15 years);
 - The impact will be long term (15 and more years); and

- The impact will be permanent.
- The *Probability*: which shall describe the likelihood of impact occurring and will be rated as follows:
 - Extremely remote: Which indicates that the impact will probably not happen;
 - Unusual but Possible: Distinct possibility of occurrence;
 - Can Occur: there is a possibility of occurrence;
 - o Almost Certain: Most likely to occur; and
 - Certain/ Inevitable / is currently occurring: Impact will occur despite any preventative measures put in place.

Rankin g	Magnitude	Reversibility	Extent	Duration	Probability
5	Very high/ don't know	Irreversible	Internatio nal	Permanent	Certain/inevita ble / already occurring
4	High		National	Long term (impact ceases after operational life of asset	Almost certain
3	Moderate	Reversibility with human intervention	Provincial	Medium term	Can occur
2	Low		Local	Short term	Unusual but possible
1	Minor	Completely reversible	Site bound	Immediate	Extremely remote
0	None		None		None

The Significance (Consequences) of the proposed Steelpoort development on vertebrates is rated as follows:

Impact Significance = (*Magnitude+ Duration+ Extent + Reversibility*) **X Probability** (2+4+2+3)X4

11X4

44 (=High Significance Ranking – see below)

RANKING	65-100	64-36	35-16	15-5	1-4
SIGNIFICANCE	Very High	High	Moderat	Low	Minor

9. LIMITATIONS, ASSUMPTIONS AND GAPS IN INFORMATION

The vertebrate team has sufficient experience and ample access to information sources to confidently compile lists of biota such as presented herein to support conclusions and suggested mitigation measures based on site visits. In instances where doubt exists, a species is assumed to be a possible occupant (viz. *Suncus* species and pythons); -this approach renders the conclusions to be robust. In instances where the possible occurrence has significant ecological implications, an intensive survey is recommended. In view of the latter, it is highly unlikely whether an intensive survey to augment this site visit will add significantly to the data base, and the additional costs are unlikely to warrant the effort. However, a third investigation phase is recommended, namely a 'walk-through' of the finalized preferred site and finalized power line routes.

Even though every care is taken to ensure the accuracy of this report, environmental assessment studies are limited in scope, time and budget. Discussions and proposed mitigations are to some extent made on reasonable and informed assumptions built on *bone fide* information sources, as well as deductive reasoning. Deriving a 100% factual report based on field collecting and observations can only be done over several years and seasons to account for fluctuating environmental conditions and migrations. Since environmental impact studies deal with dynamic natural systems additional information may come to light at a later stage. The team can thus not accept responsibility for conclusions and mitigation measures made in good faith based on own databases or on the information provided at the time of the directive. This report should therefore be viewed and acted upon with these limitations in mind.

10. RECOMMENDED MITIGATION MEASURES

Given the fact that no ecologically sensitive area or critical function has been identified, no mitigation measures are offered for the construction phase and immediately after the commissioning of the operational phase. However, it is recommended that personnel involved in bush clearing along the power line servitudes are trained to eradicate alien plants.

11. CONCLUSION

No ecologically sensitive areas or systems that warrant special conservation attention were identified on the Senakangwedi B substation sites 1, 2 or 3, or notionally along the proposed routes of the power lines connecting them. Consequently, with the present level of understanding there is no reason to redirect the proposed routes. It is furthermore not foreseen that any Red Data species in the area will ultimately be displaced or even unduly affected by the intended development.

Of the three sites proposed for the construction of the new substation, Alternative Site 1 is recommended since it is ecologically the most transformed. However, no objection will be raised should Sites 2 or 3 are selected. It is anticipated that the floral composition of the power line servitudes will be altered towards one dominated

by grass as result of regular bush clearing. It is further foreseen that, for practical reasons, fires will be avoided resulting in rank grass cover that will support higher population densities of more common pioneering terrestrial species.

It would appear that the proposed routes for the new power lines were as far as possible carefully plotted to avoid sensitive areas (Figs. 1 & 13). With the level of insight in the current phase in the decision-making process, no new sites or routes are offered that will improve on the ESKOM proposals herein evaluated. However, it is suggested that once ESKOM has made a final decision on a preferred substation site and associated route(s) for power lines, that these are subjected to a 'walk-though' scrutiny by floral and vertebrate specialists to finalize the decision-making process.

According to ESKOM's Impact Assessment Criteria, the Significance Ranking is 44, which equals a ranking of "High". We are of the opinion that this Ranking / Significance over-estimate the projected project's consequences to vertebrate species diversity and population densities.

12. LITERATURE SOURCES

Acocks, J.P.H. 1988. Veld types of South Africa, 3rd ed. *Memoirs of the Botanical Survey of South Africa*. 57: 1–146.

Alexander, G. & Marais J. 2007. A Guide to the Reptiles of Southern Africa. Struik Publishers, Cape Town 408pp.

Barnes, K.N. (ed.). 1998. The Important Bird Areas of southern Africa. Johannesburg: BirdLife South Africa.

Barnes, K.N. (ed.). 2000. The Eskom Red Data Book of Birds of South Africa, Lesotho and Swaziland. BirdLife South Africa, Johannesburg.

Birdlife South Africa. 2014. Checklist of birds in South Africa 2014. BirdLife South Africa, Johannesburg.

Boycott, R.C. & Bourquin, O. 2000. *The Southern African Tortoise Book. A Guide to Southern African Tortoise, Terrapins and Turtles*, revised edition. Privately published, Hilton.

Branch, W.R. (Editor), August 1988. South African Red Data Book – Reptiles and Amphibians. S.A.National Scientific Programmes, Report No. 151, 244 pp.

Branch, W.R. 1998. Field Guide to the Snakes and other Reptiles of Southern Africa. 3rd edition. Struik Publishers, Cape Town. 399 pp., maps, 112 plates.

Branch, W.R. 2002. 'The Conservation Status of South Africa's threatened Reptiles': 89 – 103. In:- G.H.Verdoorn & J. le Roux (editors), The State of Southern Africa's Species, Proceedings of a conference held at the Rosebank Hotel, 4 – 7 September 2001. World Wildlife Fund.

Broadley, D.G. 1990. FitzSimons' Snakes of Southern Africa. Jonathan Ball & Ad Donker Publishers. 387pp.

Bronner, G.N., Hoffmann, M., Taylor, P.J., Chimimba, C.T., Best, P.B., Mathee, C.A. & Robinson, T.J. 2003. A revised systematic checklist of the extant mammals of the southern African subregion. Durban Museum Novitates 28:56-103.

Channing, A. 2001. *Amphibians of Central and Southern Africa*. Protea Bookhouse Pretoria. 470pp.

Chittenden, H. 2007. Roberts Bird Guide. John Voelcker Bird Book Fund, Cape Town.

Department of Environmental Affairs and Tourism. 2007. National Environmental Management: Biodiversity Act, 2004 (Act 10 of 2004): Publication of Lists of Critically Endangered, Endangered, Vulnerable and Protected Species. Government Notices.

Directorate of Nature Conservation, GDACE. 2008. GDACE Requirements for Biodiversity Assessments, Version 2. Gauteng Provincial Government.

Channing, A. 2001. Amphibians of Central and Southern Africa. Protea Bookhouse Pretoria. 470pp.

De Moor I.J. & Bruton M.N. 1988. *Atlas of Alien and Translocated Indigenous Aquatic Animals in* Southern Africa. S.A.National Scientific Programmes, Report No. 144, 310pp.

Directorate of Nature Conservation, GDACE. 2008 and revised on February 2009. GDACE Requirements for Biodiversity Assessments, Version 2. Gauteng Provincial Government Department of Environmental Affairs and Tourism.

Du Preez L. & Carruthers V. 2009. A Complete Guide to the Frogs of Southern Africa. Struik Publishers, Cape Town. 488 pp.

Du Preez L.H. & Cook C.L. 2004. Giant Bullfrog Pp 300-303 in Minter, L.R., M. Burger, J.A. Harrison, H.H. Braack, P.J. Bishop, and D. Kloepfer, eds. Atlas and Red Data Book of the Frogs of South Africa, Lesotho and Swaziland. SI/MAB Series #9. Smithsonian Institution, Washington, DC.

Friedman, Y. and Daly, B. (editors). 2004. Red Data Book of the Mammals of South Africa: A Conservation Asessment: CBSG Southern Africa, Conservation Breeding Specialist Group (SSC/IUCN), Endangered Wildlife Trust. South Africa.

Gauteng Department of Agriculture, Conservation & Environment (2009). GDACE Minimum Requirements for Biodiversity Assessments Version 2. Directorate Nature Conservation, Johannesburg.

Harrison, J.A., Allan, D.G., Underhill, L.G., Herremans, M., Tree, A.J., Parker, V. & Brown, C.J. (eds.). 1997. The Atlas of Southern African Birds. Vol. 1 & 2. BirdLife South Africa, Johannesburg.

Hockey, P. A. R., Dean, W. R. J. & Ryan, P. G. (eds) 2005. Roberts – Birds of Southern Africa, VIIth ed. The Trustees of the John Voelcker Bird Book Fund, Cape Town.

Jacobsen, N.H.G. Dec.1989. A herpetological survey of the Transvaal. 3 Vols, 1621 pp., 266maps. (Unpublished Ph.D. Thesis).

Jacobsen, N.H.G. 1995. The Herpetology of the Gauteng Province, - localities and distribution maps. Pages not numbered. Internal Report, Chief Directorate of Nature and Environmental Conservation, Gauteng Province.

Knobel, J. & Bredenkamp, G. 2005. The magnificent natural heritage of South Africa. Roggebaai, Sunbird Publishers.

Kok, D.J., Du Preez, L.H. & Channing, A. 1989. Channel construction by the African Bullfrog: another anuran parental care straregy. Journal of Herpetology 23:435-437.

Low, A.B. & Rebelo, A.G. 1996. Vegetation Map of South Africa, Lesotho and Swaziland. Department of Environmental Affairs and Tourism, Pretoria.

Low, A.E. & Rebelo, A.G. (eds). 1998. Vegetation of South Africa, Lesotho and Swaziland. A companion to the Vegetation Map of South Africa, Lesotho and Swaziland. Department of Environmental Affairs & Tourism, Pretoria.

Marais, J. 2011. What's *that Reptile? A starter's guide to reptiles of southern Africa*. Struik Publishers, Cape Town. 144pp.

Marais, E. & Peacock, F. 2008. The Chamberlain Guide to Birding Gauteng. Mirafra Publishing, Centurion.

Meester, J.A.J., Rautenbach, I.L., Dippenaar, N.J. & Baker, C.M. 1986. Classification of Southern African Mammals. Transvaal Museum Monograph No. 5. Transvaal Museum, Pretoria, RSA.

Mills, G. & Hes, L. 1997. The complete book of Southern African Mammals. Struik Winchester, Cape Town, RSA.

Minter, L.R., Burger, M., Harrison, J.A., Braack, H.H., Bishop, P.J. and Kloepfer, D. eds. 2004. Atlas and Red Data Book of the Frogs of South Africa, Lesotho and Swaziland.SI/MAB Series #9. Smithsonian Institution, Washington, DC.

Mucina, L, & Rutherford, M.C. (Eds.) 2006. The vegetation of South Africa, Lesotho and Swaziland. Strelitzia 19. South African National Biodiversity Institute, Pretoria.

Rautenbach, I.L. 1978. A numerical re-appraisal of the southern African biotic zones. Bulletin of the Carnegie Museum of Natural History 6:175-187.

Rautenbach, I.L. 1982. Mammals of the Transvaal. Ecoplan Monograph No. 1. Pretoria, RSA.

SANBI & DEAT. 2009. Threatened Ecosystems in South Africa: Descriptions and Maps. South African National Biodiversity Institute, Pretoria, South Africa.

Sinclair, I., Hockey, P., Tarboton W & Ryan P. 2011. Sasol Birds of Southern Africa. 4th edition, Struik, Cape Town.

Skinner, J.D. & Chimimba, T.C. 2005. The Mammals of the Southern African Subregion. 3rd edition. Cambridge University Press.

Skinner, J.D. & Smithers, R.H.N. 1990. The Mammals of the Southern African Subregion. 2nd edition. Pretoria: University of Pretoria.

Smithers, R.H.N. 1983. The Mammals of the Southern African Subregion. Pretoria: University of Pretoria.

Tarboton, W.R., Kemp, M. I. & Kemp, A. C. 1987. Birds of the Transvaal. Transvaal Museum, Pretoria.

Tarboton, W., 2001. A Guide to the Nests and Eggs of Southern African Birds. Struik, Cape Town.

Taylor, M (ed.) 2014. The Eskom Red Data book of birds of South Africa, Lesotho and Swaziland. In press.

Taylor, P.J. 1998. The Smaller Mammals of KwaZulu-Natal. University of Natal Press: Pietermaritzburg.

Taylor, P.J. 2000. Bats of Southern Africa. University of Natal Press: Pietermaritzburg.

Van Wyk, J.C.P., Kok, D.J. & Du Preez L.H. 1992. Growth and behaviour of tadpoles and juveniles of the African Bullfrog, *Pyxicephalus adspersus* Tschudi 1838. *J Herp. Assoc. Afr.* 40:56.

13 CURRICULUM VITAE

ABBREVIATED CV RAUTENBACH. Ignatius Lourens

RAUIL	NDACH, Ighalius Louiens			
Identity number	421201 5012 00 5			
Gender	Male			
Date of birth	1 December 1942			
Nationality	South African			
Home languages	Afrikaans, fluent in English			
Postal address	45 Helgaard Street, Kilner Park, Pretoria, RSA 0186.			
	Tel no +27 12 3334112, Cell 082 3351288			
	E-mail naasrauten@mweb.co.za			
Former position	Retired Director: Planning, Northern Flagship Institute			
Present position	Consultant - Specialist Environmental Assessments,			
Project management	Research – EIAs, writing, woodworking, photo-recording			
Qualifications	B.Sc. (UP), T.H.E.D (Pta TTC), M.Sc. (UP), Ph.D.(Un.			
	Natal)			
Honours	Fellow of the Photographic Society of South Africa			
	Master photographer at club level			
	Professional Natural Scientist (Zoology) – S.A Council			
	for Natural Scientific Professions, Registration #			
	400300/05			
Notable Research Contribution	In-depth survey of the Mammals of the Transvaal			
Notable Literary Contribution	Rautenbach, Naas & Annalene Rautenbach. 2008.			
	Photography for Focused Beginners. 302pp with 250			
	images. Green Door Studio, Pretoria.			
Formal Courses	Computer Literacy, Project Management, Contract			
	Design, Senior Management			

Employment history

May 2001 - Present Self-employed, collaborator with du Plessis & Associates [display design and construction], Galago Ventures [environmental impact assessment], technical writing, and photography

April 1999 - August 2001 Director: Planning, Northern Flagship Institution

Jan 1991 - April 1999 Executive Director, Transvaal Museum

July 1967 - Dec 1990 Curator (in charge) of the Division of Mammalogy, Transvaal Museum. Promoted to Specialist Scientist rank as of June 1985

March - June 1967 Research student at the Mammal Research Institute of the Zoology Department, University of Pretoria

July 1966, Nov 1966 - Febr 1967 Member of the Smithsonian Institution's field teams as part of the 'African Mammal Project'

1966: Part-time research assistant to Prof. J. Meester, University of Pretoria

1962 - 1965 Temporary assistant during University holidays in the Nematology laboratories, Agricultural Technical Services

1992 - 2001 Founder member and non-executive director of the Board of Trustees of the Museum Park Section 21 Company

1993 - 2001 Founder member and Trustee of the privatised Museums Pension Fund

1997 - 2001 Non-executive director of the Tswaing Section 21 Company

 Professional Achievement
 Managed a research institute of 125 members of staff.

 Solicited numerous grants totalling ≥ R1 000 000. Initiated and overseen building programmes of R30 million at Transvaal Museum. Conceptualised and managed 12 display programmes.

 Research: Author and co-author of 85 scientific publications re

Research: Author and co-author of 85 scientific publications re mammalogy in peer reviewed subject journals, 18 Popular articles, 10 Books, and >400 contractual EIA research reports. Extensive field work and laboratory experience in Africa, Europe, USA, Alaska, Brazil and Mexico. B-rated by FRD as scientist of international status

Public Recognition: Public speaking *inter alia* Enrichment Lecturer on board the 6* SS Silver Wind, radio talks, TV appearances

Hobbies Technical writing, photography, field logistics, biological observations, wood working, cooking, designs.

DETAILS OF SPECIALIST CONSULTANT Abridged Curriculum Vitae: Alan Charles Kemp

Born: 7 May 1944 in Gweru, Zimbabwe **Citizenship**: South African, British **Marital status**: Married, 1 daughter, 1 son

Present work address

Naturalists & Nomads, 8 Boekenhout Street, Navors, Pretoria, 0184, South Africa Tel: (27)(12)804-7637 Fax: (27)(12)804-7637 E-Mail: leadbeateri@gmail.com

or

Naturalists & Nomads, Postnet Suite #38, Private Bag X19, Menlo Park, 0102, South Africa

Qualifications:

1965 B.Sc. Rhodes University, Zoology and Entomology as majors1966 B.Sc. Hons. Rhodes University, Zoology1973 Ph.D. Rhodes University, Zoology of Pretoria

Thesis: (Ph.D.) on ecology, behaviour and systematics of hornbills in Kruger National Park

Professional titles:

Pr.Sci.Nat. South African Council for Natural Scientific Professions (Zoological & Ecological Sciences) Registration Number 400059/09

Professional career:

- Field Research Assistant to Prof. Tom J. Cade, Section of Ecology and Systematics, Cornell University, in Kruger National Park, South Africa, Nov 1966 -Apr 1969.
- Department of Birds, Transvaal Museum, Pretoria, June 1969 August 1999, Head of Department from 1971, rising to Senior Scientist and then Head Curator by 1974.
- Elected Manager, Transvaal Museum, September 1999 July 2001, until voluntary early retirement.
- Edward Grey Institute of Ornithology, Oxford, December 2001 April 2002, drafting specialist bird texts for Gale Publishing, USA and Andromeda Press, Oxford, UK.

- Berg 'n Dal & Pretoria, April 2002 February 2003, presenting paper and later editorial assistant for book from the Mammal Research Institute, University of Pretoria, *The Kruger Experience: ecology and management of savanna heterogeneity.*
- Bangkok, March June 2003, drafting research papers for colleague at Mahidol University; touring Laos.
- Pretoria, August-December 2003, editorial assistant for book from the Mammal Research Institute, University of Pretoria, a revision of *The Mammals of Southern Africa*.
- Hala-Bala Wildlife Reserve, January December 2004, a one-year rainforest study of hornbills, raptors and owls in southern Thailand for their National Center for Genetic Engineering and Biotechnology (BIOTEC).
- Pretoria, January 2005 July 2007, organizing 4th International Hornbill Conference at Mabula Game Lodge and editing and publishing CD-ROM proceedings, and consulting on ground hornbills to Mabula, University of Cape Town and Endangered Wildlife Trust.
- Bangkok, India, Singapore, Sarawak, September 2006 April 2008. Assisted colleagues at Mahidol University, Bankok, with compilation of research paper on molecular systematics of hornbills, and travelled to see other Asian habitats and meet with other colleagues.
- Bangkok, December 2011 April 2012. Assisted colleagues at Mahidol University, Bangkok, with compilation of research papers and co-editing/writing three hornbill books together with colleagues in Singapore.

Academic career:

- Students:
 - Completed post graduate students: M.Sc. 14; Ph.D. 5.
- Author of:
 - 53 scientific papers or notes in refereed journals
 - 48 papers at national and international congresses
 - 6 scientific (unpublished) reports on environment and natural resources
 - 74 popular scientific papers.
 - 18 contributions in books
- Editorial Roles
 - Ostrich, African Journal of Ornithology (editor 1973-75).
 - Bird Conservation (International (editorial committee 1995-present)
- FRD evaluation category: C2 (Avian Biology and Systematics)

Associate positions:

- University of the Witwatersrand, Honourary lecturer, Department of Zoology (1988-2001)

Town,

- Percy FitzPatrick Institute of African Ornithology, University of Cape research associate (2001 – present).
 - Transvaal Museum, Honourary curator (2004-present)
 - Wildlife Conservation Society, New York, wildlife conservation associate (1996-present).

Membership:

- American Ornithologist's Union, Corresponding Fellow (1986- present)
- Birdlife South Africa (previously South African Ornithological Society), Ordinary Member (1969-present), President (1975-1993) of Northern Transvaal (Pretoria) Branch, Honourary Life Member of Pretoria Bird Club (2000 – present).

Special committees:

- International Ornithological Committee of 100, elected member (1989-present).
- Raptor Research Foundation, Grants assessor, Leslie Brown Memorial Fund (1985present).

Merit awards and research grants:

- 1969-86. Annual research grants from South African Council for Scientific and Industrial Research (CSIR).
- 1974. Chapman Fund Award, American Museum of Natural History, for field research in Borneo and India.
- 1986-98. Annual research award from South African Foundation for Research Development (FRD) as "C"-graded national scientist.
- 1989-95. Team member of FRD Special Programme in Conservation Biology.
- 1989-95. Team member of FRD Special Programme in Molecular Systematics.
- 1991-95. Various private sector sponsorships.
- 1992, 1994. FRD merit award to museum scientists.
- 2000. Special NRF Science Liaison award to attend 10th Pan-African Ornithological Congress, Kampala, Uganda.
- 2001. Special NRF Science Liaison award to attend 3rd International Hornbill Workshop, Phuket, Thailand.
- 2004. One year's support from Thailand's National Center for Genetic Engineering and Biotechnology (BIOTEC) for rainforest survey research.
- 2007-2008. Six month's funding to enable specialist assistance at Department of Microbiology, Mahidol University, Thailand.

Consultant

- Sept-Oct 1994 Kruger National Park, specialist consultant on ground hornbills to BBC Natural History Unit for filming of Wildife on One programme, 6 weeks.
- Oct-Nov 1996. Kruger National Park, specialist consultant on various birds to David Attenborough for BBC series Life of Birds, 3 weeks.
- Sep-Oct 1998. Kruger National Park, specialist hornbill consultant to National Geographic magazine team, 4 weeks.
- October 2001 Mala Mala, specialist consulting on ground hornbills for National Geographic film unit, 1 week.
- 2004-present >15 specialist birding and nature tours as a National South African Tourist Guide, registration number GP0770.
- 2005-present >30 Biodiversity assessments for a Ramsar wetland proposal, Important Bird Area proposal, and general scoping, G20 and specialist avifaunal EIAs.

ABBREVIATED CV

Van WYK, Jacobus Casparus Petrus (Jaco)

Identity number	680804 5041 08 4			
Gender	Male			
Date of birth	4 August 1968			
Nationality	South African			
Home languages	Afrikaans, fluent in English			
Postal address	P.O. Box 25085, Monument Park, Pretoria, 0105.			
FOStal address				
	Tel +27 12 347 6502, Cell +27 82 410 8871			
	E-mail jcpvanwyk@absamail.co.za			
Former position	Biology teacher, Wilgerivier High School, Free State.			
Present position	Co-Department Head, Environmental Education & Life			
	Sciences, Waterkloof High School			
	Consultant – Specialist Environmental Assessments,			
	EIAs, writing, photo-recording			
Qualifications	B.Sc. (U.F.S.) B.Sc. (Hon.) (U.F.S.), H.E.D (U.O.F.S.),			
	M.Sc. (U.F.S.)			
Honours	1. Professional Natural Scientist (Zoology) – S.A			
	Council for Natural Scientific Professions, Registration			
	# 400062/09			
	2. Foundation of Research Development bursary holder			
Notable Research Contribution				
Notable Activities	Field excursions for learners			
Formal Courses Attended	Outcomes Based Education, University of the			
	Witwatersrand (2002) Introductory Evolution (2008)			
	OBE, GET & FET training, 2002-2008, Education			
	Department			
	Dopartmont			

Employment history

2000 – Present Co-Department Head for Environmental Education & Life Sciences, Waterkloof High School, Pretoria.

1995 - 1999 Teach biology (Grades 8 - 12) and physics / chemistry (Grades 8 - 9) at the Wilgerivier High School, Free State. Duties include teaching, mid-level management and administration.

July 1994 – Dec 1994 Teaching botany practical tutorials to 1st year students at the Botany & Zoology Department of the Qwa-Qwa campus of the University of Free State, plant collecting, amphibian research

1993 - 1994 Mammal Research Institute research associate on the Prince Edward Islands; topics field biology and population dynamics of invasive alien rodents, three indigenous seals, invertebrate assemblages, censussing king penguin chicks and lesser sheathbills, and marine pollution

1991 - 1993 Laboratory demonstrator for zoological and entomological practical tutorials, and caring for live research material, University of the Free State

1986 - 1990 Wildlife management and eco-guiding, Mt. Everest Game Farm, Harrismith **Professional Achievements Manage** the teaching of live sciences at a large high school

	Research: Author and co-author of 40 scientific publications in peer reviewed and popular subject journals, and 5 contractual EIA research reports. Extensive field work and laboratory experience in Africa
	Public Recognition: Public speaking <i>inter alia</i> radio talks, TV
	appearances
Hobbies	Popular writing, travel, marathon running, climbing (viz Kilimanjaro), photography, biological observations, public speaking.